Township of Alloway Salem County, NJ



2023 Update Comprehensive Farmland Preservation Plan

Adopted by the Alloway Township Planning Board on April 12, 2023.

Randall E. Scheule, PP/AICP NJ Professional Planner No. 33LI00366600

Township Committee

P. Ed McKelvey, Mayor Brian K. Leady, Deputy Mayor Warren Morgan, III

Planning Board

Alexis Coleman, Chairman
Craig Kane, Vice Chairman
John Cianfrani
Kristen Coleman
Allen English
Brian Crossley
Michael DeHart, Alternate #1
Diana Eichfeld, Alternate #2
Renee Waters, Alternate #3
Warren Morgan III, Township Committee Liaison
Brittany Vanaman, Secretary

Agricultural Advisory Committee

Jack Schultz, Chairman
Al Mitchell, Vice Chairman
Louis Joyce, Secretary
Brian Lorenz
Walt Turner
John Blankenship, Alternate #2
Warren Morgan III, Township Committee Liaison

Prepared by the
Alloway Township Agricultural Advisory Committee
with assistance from
Randall E. Scheule, PP/AICP

Special acknowledgement to Matthew J. Goff (Salem County Planning Board) for his expert assistance with the maps contained in this update.

<u>Table of Contents</u>

Introduction	1
Purpose	1
Statutory Requirements	1
Alloway Township Preservation Goals	2
Chapter 1 - Agricultural Characteristics & Trends	4
1-1 National	4
1-2 New Jersey	4
1-3 Salem County	6
1-3.1 Land Patterns	6
1-3.2 Agriculture	8
1-3.3 Development Pressures	12
1-4 Alloway Township	13
1-4.1 Characteristics & Trends	13
1-4.2 Soils	19
1-4.3 Prime Farmland and Other Important Farmlands	20
1-4.4 Soil Classification	21
1-4.5 Climate, Water Resources and Irrigation	27
1-4.6 Farmland Assessment Statistics and Trends	32
Chapter 2 - Agricultural Industry Overview	33
2-1 Trends in Market Value	33
2-2 Crop Production Trends	34
2-3 Activities Supporting Agriculture	36
2-4 Other Agricultural Related Industries	39
Chapter 3 - Land Use Planning	41
3-1 Municipal Master Plan	41
3-2 State Plans	47
3-2.1 NJ State Development and Redevelopment Plan	47
3-2.2 Agricultural Smart Growth Plan for New Jersey	49
3-2.3 Salem County Farmland Preservation Plan	49
3-4 Sewer & Water	52
3-5 Innovative Planning Techniques	53

3-6 Development Pressure	63
Chapter 4 - Farmland Preservation Program	67
4-1 State Programs	67
4-1.1 Farmland Assessment	67
4-1.2 Permanent Preservation Programs	68
4-1.3 Salem County Preserved Farmlands	79
4-2 Salem County Farmland Preservation Programs	79
4-2.1 Salem County ADA	81
4-2.2 Alloway Preserved Lands	85
4-2.3 Program Coordination	88
4-2.5 Monitoring Preserved Land	93
Chapter 5 - The Future of Preservation	95
5-1 Preservation Goals and Objectives	95
5-1.1 Project Area	96
5-2 Eligibility and Ranking Criteria	102
5-3 Ancillary Policies for Preservation Applications	103
5-3.1 Approval of Housing Opportunities	103
5-3.2. Division of the Premises and Approval of Exceptions	104
5-4 Funding Plan	105
5-5 County Cost Share	110
5-6 Program Resources	111
5-7 Factors Limiting Preservation Implementation	111
Chapter 6 - Economic Development	113
6-1 Plans and Initiatives	113
6-2 Consistency with State and County Planning Efforts	113
6-3 Existing Programs.	114
6-3.1 Farmer Support	115
6-3.2 Agricultural Promotion, Markets and Sales	117
6-3.3 Agricultural Support Businesses	119
6-3.4 Research and Innovation: Identifying Emerging Trends	119
6-4 Potential Strategies and Anticipated Trends	120
6-4.1 Farmer Support	121
6-4.2 Direct Marketing	122
6-4.3 Research and Innovation: Identifying Emerging Trends	123

6.5 Actions for Utilizing Economic Development Initiatives
Chapter 7 - Natural Resource Conservation
7-1 Natural Resources Conservation
7.1.1 Natural Resources Conservation Service
7.1.2 Soil Conservation District
7-2 Natural Resource Protection Program
7-3 Water Resources, Waste Management, Energy Conservation Planning,
Outreach and Incentives
7-4 Outreach and Incentives
Chapter 8 - Sustainability of Agriculture
8-1 Industry Support
8-1.1 Right-to-Farm and Farm Buffers
8-1.2 Zoning Regulations
8-1.3 Farmland Assessment Act
8-2 Other Strategies

Introduction

Alloway Township's first Farmland Preservation Plan was adopted by the Alloway Township Planning Board at a public hearing October 12, 2011. This Farmland Preservation Plan update satisfies the requirements in the SADC's rules (NJAC 2:76-17A) as set forth in the SADC's "Guidelines for Developing a Municipal Comprehensive Farmland Preservation Plan." The plan incorporates recommendations from the 2006 edition of the Agricultural Smart Growth Plan for New Jersey and is consistent with the Planning Incentive Grant Statute (NJSA 4:1C-43.1), and the New Jersey Department of Agriculture Guidelines for Plan Endorsement under the State Development and Redevelopment Plan.

Purpose

This 2022 update of the Farmland Preservation Plan addresses SADC's new rules for submitting applications and a Municipal Comprehensive Farmland Preservation Plan to the State Agriculture Development Committee to maintain the Township's eligibility for preservation funds through the Planning Incentive Grant program.

Statutory Requirements

The New Jersey Municipal Land Use Law <u>NJSA</u> 40:55D-28 defines the mandatory and discretionary elements of a municipal master plan and permits the inclusion of a Farmland Preservation Plan Element, when appropriate.

The State Agriculture Development Committee, created by the N.J. Legislature to administer the state's historic 1983 Agriculture Retention and Development Act (NJSA 4:1C-11), requires the adoption of a Farmland Preservation Plan for a municipality to be eligible for preservation funds through the Planning Incentive Grant program (NJSA 4:1C-43.1). This Farmland Preservation Plan satisfies the requirements in the SADC's new rules (NJAC 2:76-17A) and set forth in the SADC's "Guidelines for Developing a Municipal Comprehensive Farmland Preservation Plan". The plan incorporates recommendations from the 2006 edition of the Agricultural Smart Growth Plan for New Jersey and is consistent with, the Planning Incentive Grant Statute (NJSA 4:1C-43.1), and the New Jersey Department of

Agriculture Guidelines for Plan Endorsement under the State Development and Redevelopment Plan.

SADC requirements for a Municipal Comprehensive Farmland Preservation Plan include information on:

- Characteristics and trends of the municipality's agricultural land base.
- An overview of the municipality's existing agricultural industry.
- Exploration of the Township's land use planning context for farmland preservation and agricultural retention.
- Description of the municipality's farmland preservation program.
- Description of the municipality's farmland preservation goals and objectives for the next 10 years.
- Agricultural economic development strategies that support a sustainable industry.
- Municipal efforts to coordinate regional efforts that promote conservation of natural resources.
- Description of the municipality's vision for farming and the agricultural industry beyond preservation of the land base.

Alloway Township Preservation Goals

By March 28, 2011, Alloway Township had preserved 3,080 acres or approximately 23 percent of its farmland through the state's programs. Alloway Township's five-year goal (2010 - 2015), as recommended by the Agricultural Advisory Committee, is to preserve an additional 1,030 acres by 2015. Within the next decade or by 2020, it is the Township's objective to preserve an additional 1,030 acres for a total of 4,110 acres. The Township will continue to aggressively adopt and implement land use ordinances and other strategies and programs that will protect farmland, agricultural operations, and critical natural resources.

As of September 8, 2020, the Township in partnership with the State and County has preserved 4,125 acres of farmland surpassing the 2020 goal of 4,110 acres set in the 2010 Farmland Preservation Plan. As of September 2, 2021, total preserved farmland in Alloway Township is 5,179 acres

Specifically, Alloway Township's land use goals as they relate to agriculture are to:

- Carefully balance and center growth to minimize impact on agricultural operations on prime land.
- Identify potential new agricultural project areas.
- Identify at-risk farming parcels for preservation.
- Seek preservation of contiguous farmland and critical open space.
- Preserve farming operations on prime agricultural land.
- Retain the rural agricultural character of Alloway Township.
- Adopt land use ordinances that protect current agri-business operations.
- Attract new agri-business operations to the Township.
- Preserve the farmer and the farm communities.
- Obtain funding via the Planning Incentive Grant and other programs to purchase the development rights to agricultural land.

<u>Chapter 1 - Agricultural Characteristics & Trends</u>

1-1 National

The 1950 Census of Agriculture indicates there were approximately five million farms in the United States encompassing 1.2 billion acres of land. Between 1850 and 1950 the number of farms tripled, peaking in 1935 when there were nearly seven million. The average farm size in 1950 was 215 acres compared with 146 acres in 1900.

In the 2007 Census of Agriculture the number of farms in the United States was less than half that number, declining to 2.20 million. During the same period the land devoted to farming declined to just over 922 million acres. The average farm size in the nation increased from 215 acres in 1950 to 418 acres in 2007.

Table 1-1 National Agricultural Indicators

Census Year	Number of Farms (millions)	Average Farm Size (acres)	Land in Farms (acres)
1900	5.73	146	839 million
1950	5.38	215	1,159 million
2002	2.12	441	938 million
2007	2.20	418	922 million
2017	2.04	441	900 million

Source: Census of Agriculture (1900, 1950, 2002, 2017)

1-2 New Jersey

The pressures on the agricultural industry have been particularly evident in New Jersey. New Jersey is the most urbanized state in the nation, and New Jersey's land prices are among the highest in the country. These two factors combine for continuous pressure on Garden State agriculture, where farmers farm in the shadow of the Boston to Washington metropolitan corridor. New Jersey, however, is blessed with productive soils and favorable growing conditions, and the agriculture trends reflect a continuous reshaping of farm efficiencies and marketing.

The desire to preserve farmland is particularly compelling in places like southern New Jersey where the potential for significant residential, commercial, or urban development exists. Reasons for farmland preservation often include economic, cultural, and aesthetic benefits, such as:

- preserving the livelihood of local farmers
- > protecting the economic base of rural communities
- > upholding the historical heritage of communities
- > maintaining the scenic aspects of the area

A 1964 state law to provide special tax relief to qualifying farms and the launching of a program in 1983 to preserve farmland and open space created a positive, countervailing force to urban sprawl and the pressures to sell land. In 2005, New Jersey led the nation in farmland preservation with 140,000 acres of its approximately 805,000 acres in permanent preservation. According to the New Jersey State Agriculture Development Committee 241,672 acres were preserved on 2,729 farms statewide as of September 2, 2021.

While agriculture remains viable in New Jersey, the pressures are great and the trend is downward in the number of acres being actively farmed.

- Number of Farms: In 1950, the U.S. Census of Agriculture reports that there were 24,838 farms in New Jersey. In 2007, the number of New Jersey farms was 10,327, a decline of 60 percent in the number of operating farms. In 2017, there were 9,883 farms in New Jersey.¹
- Acreage: The Census of Agriculture reports that the land devoted to agriculture in 1950 was 1.73 million acres, or 37 per cent of the state's land. In 2007, agricultural land is reported to represent less than 18 percent of the state's land area, or 733,450 acres according to the Census. The amount of land in farms in 2017 was 734,084 acres.²
- Farm Size: The 2007 Census of Agriculture indicates that the average-sized farm in New Jersey is 71 acres, which is remarkably similar to the 1950 average size of 70 acres but considerably lower than the 1974 average of 130 acres. Median farm size was 23 acres in 1997, 22 acres in 2002, and 17 acres in 2007. The average farm size in 2017 was 74 acres and the median was 16 acres. According to the 2007 Census, eighty-five percent of the farms in New Jersey are less than 100 acres. In 2017, 79 percent of the

5

¹ USDA National Agricultural Statistics Service, 2017 Census of Agriculture

² Ibid.

total farms were less than 100 acres in size.³ Approximately nine percent are in the 100 to 500-acre range (12% in 2017), and 2 percent (3% in 2017) are between 500 and 1000 acres in size. Only 1 percent (2% in 2017) of the farms in New Jersey encompass more than 1,000 acres.

Table 1-2
New Jersey Agriculture – Historical Highlights

Census Year	Number of Farms	Average Farm Size	Total Farm Acreage
1950	24,838	69.5	1,725,441
1959	15,459	89	1,379,002
1964	10,641	109	1,155,597
1969	8,493	122	1,035,678
1974	7,409	130	961,395
1978	7,984	124	987,309
1982	8,277	111	916,331
1987	9,032	99	894,426
1992	9,079	93	847,595
2002	9,924	81	805,682
2007	10,327	71	733,450
2017	9,883	74	734,084

Source: Census of Agriculture - State Data

1-3 Salem County

1-3.1 Land Patterns

Salem County's 338 square miles makes it the 10th largest of the 21 New Jersey counties, but it is the least densely populated with 200 persons per square mile. Salem County's population, at 66,083, is less than one per cent of the State's population. The County's population has remained relatively unchanged from the

_

³ Ibid.

1980 to the 2010 US Census. According to the Census Bureau's estimates Salem County experienced a 2.8% increase between 2000 and 2008 to 66,141 residents. There is a recognized trend of population shift in the past decade from the western urban towns to the interior and eastern rural communities. Alloway Township consists of 32.8 square miles of land and is located in the eastern central part of Salem County. As of the 2019 Census estimate, the county's population was 62,385, representing a 5.6% decrease from the 66,083 enumerated at the 2010 Census, in turn increasing by 1,798 from the 64,285 counted in the 2000 Census.

Pilesgrove Manhington Legend Smart Growth Zone 2012 LAND USE / LAND COVER URBAN 36,177 AGRICULTURE 1.407 FOREST 7.063 BARREN LAND WETLANDS WATER 2012 LAND USE Salem County Department of Planning and Agriculture & LAND COVER digital data. This secondary pro by the NJDEF and is not State a 110 Fifth Street, Salem, NJ 68079 Phone: 856-935-7510 ext. 8414 Fax: 856-935-3830 SALEM COUNTY **NEW JERSEY** ate June 2, 2015 Revised. brawn by: MJG Checked by: KDR

Map 1 Salem County Land Use/Land Cover

Salem County, despite its close proximity to the metropolitan areas of Wilmington and Philadelphia, has retained its traditional land use and settlement patterns.

According to the NJDEP 2015 LU/LC data 12.54% of the County's land has been developed for residential, commercial, or industrial use which is essentially identical to the 2002 data. The remaining 87.46% of the County is dedicated to either farmland or environmental uses such as tidal and freshwater wetlands, lakes, ponds, and forests. See Map 1.

1-3.2 Agriculture

Ten percent of New Jersey's farmland is located in Salem County, and of its nearly 100 different soils classified by the United States Natural Resources Conservation Service, approximately 45 percent of the County's soils are rated as prime. This, of course, is also an attractive soil for development.

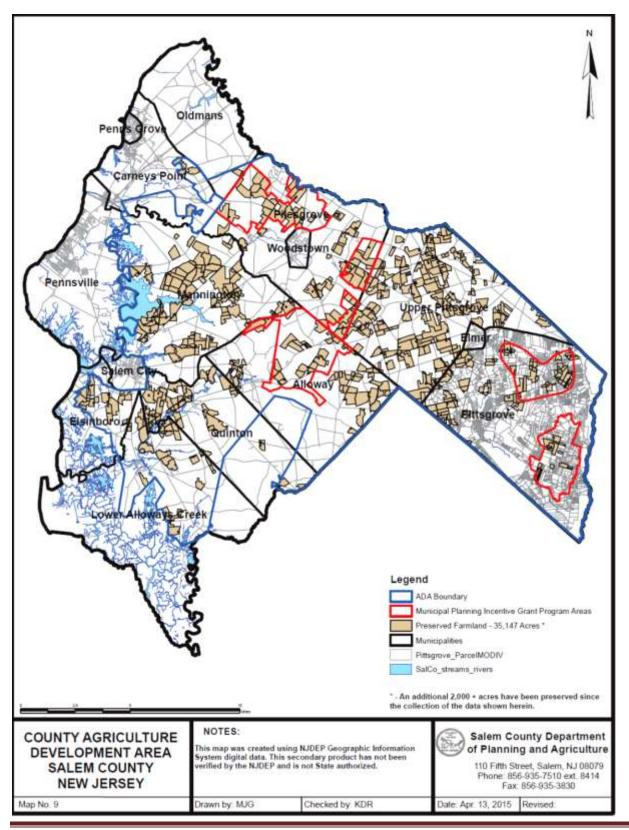
According to the 1992 Census of Agriculture, \$54.4 million worth of agricultural products were produced in Salem County. By 2002, that market value had increased to \$72.5 million and in 2007, Salem County's vast farmlands produced \$79,962,000 in farm products (2007 Census of Agriculture). This placed the County fifth in New Jersey for value of farm products produced. In the intervening ten years, the total market value of agricultural products sold in Salem County had grown to \$102.3 million.⁴

The 1977 Census of Agriculture identified 716 farms in Salem County, with a decrease to 648 farms in 1982, and an increase in the number of farms since with 752 in 1992, 753 farms by 2002 and 759 farms totaling 96,530 acres in 2007. Exhibiting a positive trend, there were 781 farms in Salem County totaling 98,239 acres in 2017.

⁴ Ibid.

⁵ Ibid.

Map 2
Salem County Preserved Farms



The Census of Agriculture indicates the average sized farm in Salem County had decreased from 149 acres in 1982, to 139 in 1992, 128 acres in 2002 and 127 acres in 2007. The actual acreage farmed by one operator through rental of land is higher however. The median sized farm in 2002 was 40 acres; in 2007 the median size had declined to 28 acres. The average farm size in the County was 126 acres and the median was 25 acres in 2017.⁶ The following table illustrates the trend in farm size from 1987 through 2017.

Salem County Farms by Size					
Year	Average	Farm Size	Median F	Farm Size	
	Acres	% Change	Acres	% Change	
1987	137	NA	NA	NA	
1992	131	-4.4	NA	NA	
1997	139	6.1	48	NA	
2002	128	-7.9	40	-16.7	
2007	127	-0.8	28	-30.0	
2012	123	-3.1	32	14.3	
2017	126	2.4	25	-21.9%	

The 2005 U.S. Department of Agriculture statistics show that Salem County ranked first in the state in wheat, barley, sweet corn and potato production. The County's 2007 corn production of 2,253,406 bushels was 22% of the state's total production. Salem County farms occupy more than a third of (38% as seen from the *NJDEP Land Use/Land Cover* data) the land in the County. These statistics point out both the scale of the County's agricultural business and its significant contribution to New Jersey's reputation as the Garden State.

Salem County's farm production remains relatively unchanged compared to other Counties, although some nursery production is replacing traditional field crops. Salem County ranks first in the state for production of wheat, barley, sweet corn, and potatoes, and second for milk production, soybeans, asparagus, and corn harvested for grain.

In 2008, there was a total of 119,195 acres in farmland assessment. Top crops by acreage were soybeans, grain corn, forages, vegetables, and wheat. Total area assessed as farmland decreased by 4.9 percent to 113,421 acres in 2017.

-

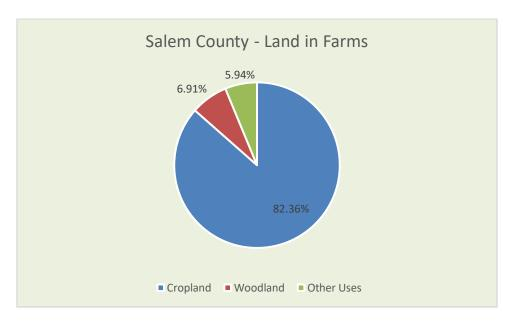
⁶ Ibid.

Due to its location in the southwestern corner of the state, Salem County has been somewhat removed from the land conversion pressures within commuting distance to New York and Philadelphia, and shoreline destinations. The favorable property tax rate in Delaware also has stemmed the demand for "bedroom" housing in Salem County.

In October 2009 the NJSADC announced the preservation of the 200th farm in Salem County. The New Jersey Conservation Foundation (NJCF) purchased the development rights to the 51-acre Kern farm – making it the County's 200th preserved farm – for \$509,990. That purchase was made possible by 50 percent cost-sharing grants from the State Agriculture Development Committee (SADC) and the U.S. Department of Agriculture's Natural Resources Conservation Service through its Farm and Ranch Lands Protection Program.

NJCF began preserving farmland in Salem County in 1991, with 1,060 acres preserved to date. It was the first nonprofit to cost-share in farmland preservation with both the State and Salem County, and is a sponsor of the www.salemcountyagritourism.com website.

The State has been a strong partner in farmland preservation in Salem County, providing 76.45% of the total \$174.7 million invested in farmland preservation as of July 31, 2020. The SADC administers New Jersey's Farmland Preservation Program, and has permanently preserved 238,283 acres statewide under the program, including 40,234 acres in Salem County. Salem County ranks first statewide in acreage of preserved farmland under the Farmland Preservation Program and second in number of preserved farms under the program.



Source: USDA, National Agricultural Statistics Service, 2017 Census of Agriculture

1-3.3 Development Pressures

In New Jersey, the threats to sustained farming profitability and economic use of natural resources have changed. Traditional risks like weather, markets, and finance (interest rates or debt) remain with farmers. But New Jersey farmers have newer risks to production like intolerable levels of deer damage to crops in suburbanizing areas. They have newer threats to viability in asset cost (rapidly rising suburban land values) and input cost (supplies farmers buy at retail) prices rising faster than inflation while the prices farmers receive stagnate. This cost/price squeeze generates returns too low for many farm families, at the same time that contentious New Jersey policy issues like downzoning threaten farmers' most valuable resource asset: land equity. Sustainable agriculture recognizes that in New Jersey, farmers do not stand alone. New Jersey farmers often experience "border dispute" property rights problems requiring mutual support between farmers and their neighbors.

In Salem County, demands for housing are increasing due to the relatively affordable price of land as land becomes scarcer in other counties. Adding to increased interest from developers, Salem County's agricultural industry has been under increasing pressure for the following reasons:

• The conversion of land in the region and regulatory pressure has resulted in the loss of food processors, equipment suppliers, and other key components for a sustainable agricultural industry.

- The extent of the conversion of land to non-agricultural uses in close proximity to Salem County has represented a constant diversion of investment dollars needed for the agricultural industry.
- The tendency for large lot development has resulted in the infringement of non-agricultural uses in the agricultural districts, which impedes and interferes with the needs of an efficient agricultural operation. This negatively affects borrowing power and financial security.
- Threat of conversion for renewable energy uses, and warehouse development along transportation corridors in the county.

Other factors of particular concern are:

- Anti-agricultural attitudes and mistrust of new citizens toward existing agricultural operations.
- Need to supplant farm income through the sale of acreage or lots.
- Relatively affordable price of Salem County farmland and cost of development, especially in Townships without updated ordinances.
- Concerns about the long-term viability of agriculture in New Jersey impacts agricultural investment decisions.
- Ownership of large land holdings by corporations, estates, and fewer farm families creates potential for rapid conversion of vast tracts of farmland.
- Rising labor costs, prevailing wage rates, availability of legal labor, and a burdensome regulatory climate.

1-4 Alloway Township

1-4.1 Characteristics & Trends

Traditional settlement patterns from the early 1800's are still in place. Although basically an agricultural community, some industry did exist during the initial settlement of the Township. As with other rural communities in Salem County, the Industrial Revolution bypassed Alloway Township. The most significant industrial developments of the time were a glass factory at Wistarburg and shipbuilding along Alloway Creek. Much of Alloway's present development was shaped by these two industrial concerns and the agricultural prosperity of the area.

Alloway developed into a rural agricultural community with slow growth rates until increased residential activity in the mid-1900s began to change the traditional rural character into a residential or "bedroom" community. Table 1-3 illustrates changes to the Township's population beginning in 1850 through 2008. It is noted that a significant loss of population occurred between 1870 and 1880 due to the annexation of lands creating Quinton Township.

The Township, however, remains predominantly rural. Single family housing and small developments with more than 20 housing units are now infringing on farmland and open space. The Village of Alloway remains the central, quaint commercial center. Residential clusters have developed along Commissioners Pike and Alloway Lake. Except for the village area, houses are on private well and septic. A restricted sewer line from the Alloway Village area to nearby Quinton, connecting both communities into the Salem City infrastructure was completed in 2009.

Alloway is comprised of 21,703 acres within 32.8 square miles in the south easterly part of Salem County. Route 540 provides easy access to I-295 and the NJ Turnpike and on to Wilmington and Philadelphia. Route 40 provides an easy ride to Atlantic City, and Route 49 provides easy access to Cape May County's beach resorts.

Map 3
<u>Alloway Township Agricultural Lands</u>

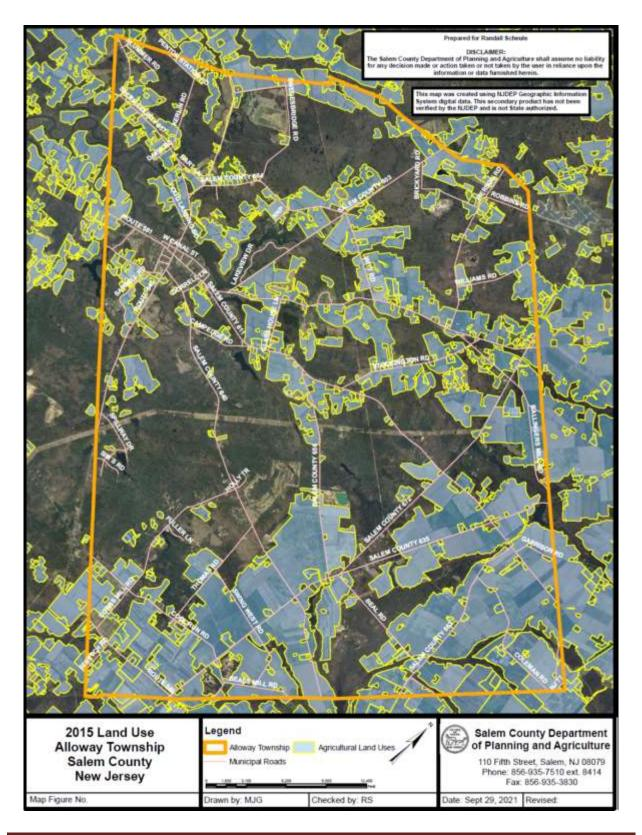
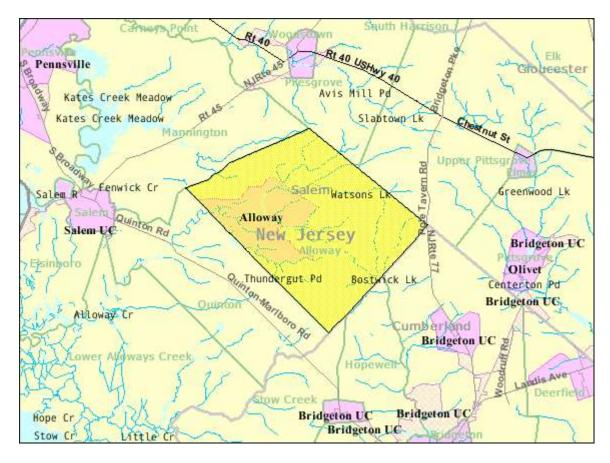


Table 1-3
<u>Alloway Township Population</u>

Year	Population	Change	% Change
1850	2,530		
1860	2,899	369	14.6
1870	3,062	163	5.6
1880	1,917	(1,145)	(-37.4)
1890	1,675	(242)	(12.6)
1900	1,528	(147)	(8.8)
1910	1,533	5	0.3
1920	1,431	(102)	(-6.7)
1930	1,575	144	10.1
1940	1,705	130	8.3
1950	1,792	87	5.1
1960	2,226	434	24.2
1970	2,550	324	14.6
1980	2,680	130	4.3
1990	2,795	115	4.2
2000	2,774	(21)	-0.8
2010	3,467	693	20.0
ACS 2018 5-year	3,355	(112)	-3.0

Source: U.S. Census Bureau

Map 4
Location Map - Alloway Township



Source: U.S. Census Bureau

According to the February 2007 TDR Feasibility Study,⁷ less than 10 percent of the rural township is developed, 22 percent is wetland or open water, and commercial use constitutes approximately 3 per cent of the land area. Although the original source of this data is not cited, the data is consistent with the 1975 Comprehensive Plan that indicates 8.4% of the Township's land was developed.

Alloway's population base has remained stable from 1980-2000, according to a 1999 report from the Population Division of the US Census Bureau. Population gains from the first decade were offset by decreases in the second decade. Alloway is flanked by two townships — Pilesgrove and Upper Pittsgrove — that experienced double digit population increases between 1990-2000, 20.7% and 10.4%, respectively. Hopewell and Upper Deerfield in adjacent Cumberland County also experienced significant

⁷ Alloway, Quinton and Elsinboro Townships Feasibility Study for Inter-municipal Transfer of Development Rights, February 2007, Sarah Birdsall, page 6.

growth. During that same period, Alloway had a net decrease in population of 0.8%. The Census cites Alloway's population at 2,680 in 1980, increasing to 2,795 in 1990, and decrease slightly to 2,774 in 2000.

As of the 2010 United States Census, the Township's population was 3,467, reflecting an increase of 693 from the 2,774 counted in the 2000 Census, which had in turn declined by 21 from the 2,795 counted in the 1990 Census. According to the 2019 American Community Survey 5-year estimate, the Township's population is 3,357.

According to the Tax Assessor, there were 13,305 acres of farmland assessed property in the Township in 2007 representing 61.3% of the Township's land area. Significant acreage has been preserved in the environmentally sensitive areas of Thundergut Pond Wildlife Management Area through partnerships primarily with environmental groups. SADC data indicates 13,678 acres of farmland assessed lands in the Township as of 2017.

An inventory listing of farm properties with farmland assessment is included in the Appendix E. Map 1 illustrates all agricultural land use in the Township. According to farmland assessment data, Alloway is listed as 13th in the state in total farmland assessed acres. Alloway is 11th in terms of aces in "active agriculture" (Cropland Harvested + Cropland Pastured + Permanent Pasture). Summary data provided by SADC indicates that Alloway Township is ranked #10 statewide for acres preserved and under farmland assessment. In Salem County, Upper Pittsgrove and Pittsgrove Townships are ranked #1 and #2, respectively.

Alloway Township considers all of its farmland worthy of preservation, and for purposes of the Planning Incentive Grant, identifies Project Areas to complement the areas identified in the County Plan. Critical targeted areas are identified to 1) encourage linking existing large areas, 2) acquire infill farms to further solidify preserved areas, and 3) facilitate parcels which are not located in Salem County's Project Area.

Alloway has a diverse commodity base that includes grain, forage, vegetable, nursery, small livestock, dairy, and timber. The Application for Farmland Assessment for 2009 attests to the diversity of agricultural and horticultural activities in the Township.

1-4.2 Soils

The word "soil," like many common words, has several meanings. In its traditional meaning, soil is the natural medium for the growth of land plants, whether or not it has discernible soil layers. People consider soil important because it supports plants that supply food, fibers, drugs, and other wants of humans and because it filters water and recycles wastes.

Soils are also classified by the United States Natural Resources Conservation Service according to their capability to support development and agriculture. A system which consists of eight soil classes examines each group of soils for its limitations for farming, damage risk for use as cropland and response to agricultural and development purposes.

Land capability classification shows, in a general way, the suitability of soils for most kinds of field crops. Crops that require special management are excluded. The soils are grouped according to their limitations for field crops, the risk of damage if they are used for crops, and the way they respond to management. The criteria used in grouping the soils do not include major and generally expensive land forming that would change slope, depth, or other characteristics of the soils, nor do they include possible but unlikely major reclamation projects. Capability classification is not a substitute for interpretations designed to show suitability and limitations of groups of soils for forestland or for engineering purposes.

In the capability system, soils are generally grouped at three levels—capability class, subclass, and unit. Capability classes, the broadest groups, are designated by the numbers 1 through 8. The numbers indicate progressively greater limitations and narrower choices for practical use. The classes are defined as follows:

- ➤ Class 1 soils have slight limitations that restrict their use.
- ➤ Class 2 soils have moderate limitations that restrict the choice of plants or that require moderate conservation practices.
- ➤ Class 3 soils have severe limitations that restrict the choice of plants or that require special conservation practices, or both.
- ➤ Class 4 soils have very severe limitations that restrict the choice of plants or that require very careful management, or both.
- ➤ Class 5 soils are subject to little or no erosion but have other limitations, impractical to remove, that restrict their use mainly to pasture, forestland, or wildlife habitat.

- ➤ Class 6 soils have severe limitations that make them generally unsuitable for cultivation and that restrict their use mainly to pasture, forestland, or wildlife habitat.
- ➤ Class 7 soils have very severe limitations that make them unsuitable for cultivation and that restrict their use mainly to grazing, forestland, or wildlife habitat.
- ➤ Class 8 soils and miscellaneous areas have limitations that preclude commercial plant production and that restrict their use to recreational purposes, wildlife habitat, watershed, or esthetic purposes.

1-4.3 Prime Farmland and Other Important Farmlands

In an effort to identify the extent and location of important farmlands, the Natural Resources Conservation Service, in cooperation with other interested Federal, State, and local government organizations, has inventoried land that can be used for the production of the Nation's food supply.

Prime farmland is one of several kinds of important farmland defined by the U.S. Department of Agriculture (USDA). It is of major importance in meeting the Nation's short- and long-range needs for food and fiber. Because the supply of high-quality farmland is limited, the USDA recognizes that responsible levels of government, as well as individuals, should encourage and facilitate the wise use of our Nation's prime farmland.

Prime farmland, as defined by the USDA, is land that has the best combination of physical and chemical characteristics for producing food, feed, forage, fiber, and oilseed crops and is available for these uses. It could be cultivated land, pastureland, forestland, or other land, but it is not urban or built-up land or water areas. The soil qualities, growing season, and moisture supply are those needed for the soil to economically produce sustained high yields of crops when proper management, including water management, and acceptable farming methods are applied. In general, prime farmland has an adequate and dependable supply of moisture from precipitation or irrigation, a favorable temperature and growing season, acceptable acidity or alkalinity, an acceptable salt and sodium content, and few or no rocks. It is permeable to water and air. It is not excessively erodible or saturated with water for long periods, and it either is not frequently flooded during the growing season or is protected from flooding. Slope ranges mainly from 0 to 6 percent.

Unique farmland is land other than prime farmland that is used for the production of specific high-value food and fiber crops, such as citrus, tree nuts, olives, cranberries, and other fruits and vegetables. It has the special combination of soil quality, growing season, moisture supply, temperature, humidity, air drainage, elevation, and aspect needed for the soil to economically produce sustainable high yields of these crops when properly managed. The water supply is dependable and of adequate quality. Nearness to markets is an additional consideration. Unique farmland is not based on national criteria. It commonly is in areas where there is a special microclimate, such as the wine country in California.

In some areas, land that does not meet the criteria for prime farmland is considered to be farmland of statewide importance for the production of food, feed, fiber, forage, and oilseed crops. The criteria for defining and delineating farmland of statewide importance are determined by the appropriate State agencies. Generally, this land includes areas of soils that nearly meet the requirements for prime farmland and that economically produce high yields of crops when treated and managed according to acceptable farming methods. Some areas may produce as high a yield as prime farmland if conditions are favorable. Farmland of statewide importance may include tracts of land that have been designated for agriculture by State law.

1-4.4 Soil Classification

In addition to a soil series and a soil profile, soil is also classified broadly into groups which determine suitability for potential land uses within the community. Table 1-4 lists the following Alloway Township soils.

<u>Hydrologic Group</u>. Soils are classified by the Natural Resource Conservation Service into four Hydrologic Soil Groups based on the soil's runoff potential. The four groups are A, B, C, and D. A's generally have the smallest runoff potential and are classed as extremely well, or excessively drained and D's the greatest, highly erodible soils. Well-drained soils are the best suited to agriculture and also building sites.

<u>Drainage Class</u>. Soils are classified by their ability to absorb water. Drainage classes are described as very poorly drained, poorly drained, moderately well drained, well drained, and excessively drained.

<u>Hydric Soils</u> are classed as being hydric or non-hydric. Hydric soils are found to a limited extent in Alloway Township mainly associated around the Cohansey River and the Delaware Estuary. The Natural Resources Conservation Service defines

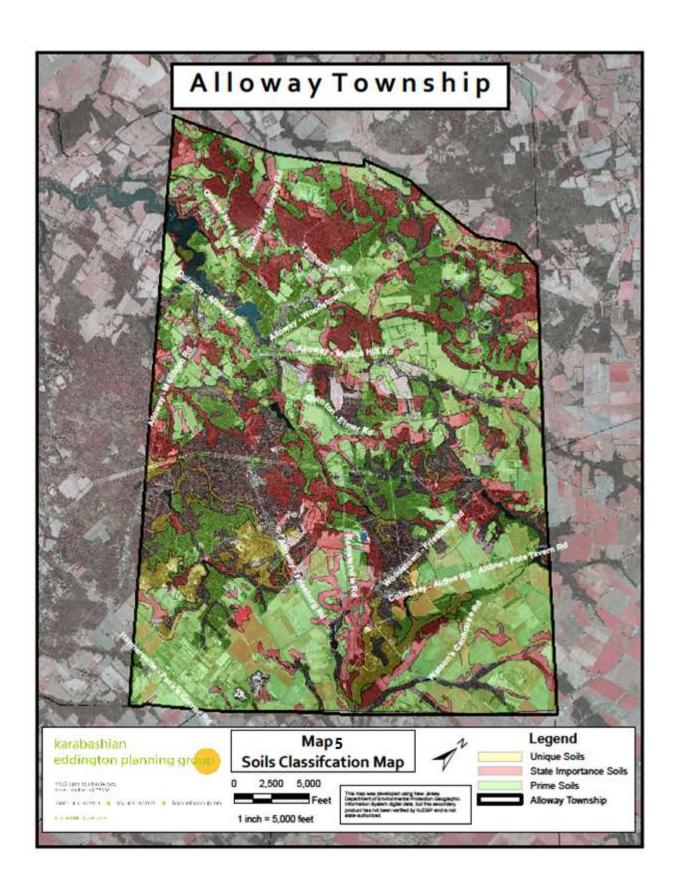
hydric soil as soil which is poorly drained or very poorly drained and during the growing season has either:

- 1) Water table at the surface for sands within a depth of 20 inches.
- 2) Water table within 0.5 foot of the surface for soils with permeability of > 6 inches/hour within a depth of 20 inches.
- 3) Water table within 1.0 foot of the surface for soils with permeability of < 6.0 inches/hour within a depth of 20 inches.
- 4) Soils which are frequently ponded for long or very long periods during the growing season.
- 5) Soils which are frequently flooded for long or very long periods during the growing season.

<u>Limitation for Development Soil</u> properties influence the development of building sites, including the selection of the site, the design of the structure, construction, septic suitability, and maintenance. Limitations are most often classified as not limited, limited, severely limited.

<u>Agriculture</u>: Prime, Statewide and Unique Soils Soil suitability for agricultural production is also classified by limitation.

Class I soils have virtually no limitation to agricultural cultivation and little to no conservation management of the soil is necessary. Class II soils have a few very easily managed limitations to production. Together these two soil classes are known as Prime Soils. Prime soils have the best combination of physical and chemical characteristics for producing high yield food, feed, and fiber. Soils with increasing limitations to cultivation and production are classed as III, IV, and V. Soils known as Statewide Important soils are generally class III soils with some limitations for agricultural production and which will require special conservation practices to maintain productivity.



<u>Unique Soils</u> are characterized as limiting for many types of production but uniquely suited for specialty crops such as cranberries or blueberries. Class V soils are generally classified as *other* and are most often associated with wetlands and tidal estuaries and have little to no agricultural value.

Alloway's soils are predominantly *prime* and are rich in agricultural value consisting of 16 soil series types and 42 variations within those series, as identified by the United States Natural Resources Conservation Service (Refer to Table 1-4). The majority of the Township's soils (76.7%) are considered Prime Farmlands (P-1).

Another 17.3 percent of Alloway's soils are classified as Farmland of Statewide Importance (S-1), and 73.9 acres (less than 1%) are hydric soils, but are classed as Farmlands of Statewide Importance when drained. Of the remaining two classifications, 4 percent of Alloway Township soils are categorized as Unique Soils when drained. Two of the Township's soils are classed as Farmland of Local Importance (L-1). The balance of all soils (371 acres, or about 2%) is made up of soils that have not been classified. These designations of soils within Alloway Township are shown in Table 1-4.

Table 1-4
<u>Alloway Township Soils</u>

Soil Code	Soil Name	Acres	% of All Soils	Designation
AhpB	Alloway loam, 2 to 5 percent slopes	3376.56	8.14	N/C
AhpC	Alloway loam, 5 to 10 percent slopes	414.83	1.00	N/C
AhmB	Alloway sandy loam, 2 to 5 percent slopes	414.12	1.00	N/C
AhrA	Alloway silt loam, 0 to 2 percent slopes	571.40	1.38	N/C
AhrB	Alloway silt loam, 2 to 5 percent slopes	679.55	1.64	N/C
AuhB	Aura gravelly sandy loam, 2 to 5 percent slopes	67.05	0.16	P
AuhC	Aura gravelly sandy loam, 5 to 10 percent slopes	7.24	0.02	P
AupB	Aura loam, 2 to 5 percent slopes	90.92	0.22	P/S
AucB	Aura loamy sand, 2 to 5 percent slopes	16.97	0.04	P
AugB	Aura sandy loam, 2 to 5 percent slopes	485.91	1.17	P/S
AugC	Aura sandy loam, 5 to 10 percent slopes	39.61	0.10	P
ChsAt	Chicone silt loam, 0 to 1 percent slopes, frequently flooded	1048.20	2.53	Н
ChtA	Chillum silt loam, 0 to 2 percent slopes	114.33	0.28	N/C
ChtB	Chillum silt loam, 2 to 5 percent slopes	7450.57	17.97	N/C
DocB	Downer loamy sand, 0 to 5 percent slopes	1340.27	3.23	S
DocC	Downer loamy sand, 5 to 10 percent slopes	169.41	0.41	N/C

Soil Code	Soil Name	Acres	% of All Soils	Designation
DoeB	Downer sandy lo9am, 2 to 5 percent slopes	91.16	0.22	N/C
DopB	Downer-Galestown complex, 0 to 5 percent slopes	483.53	1.17	N/C
EveB	Evesboro sand, 0 to 5 percent slopes	452.64	1.09	N/C
EveC	Evesboro sand, 5 to 10 percent slopes	455.59	1.10	N/C
FodB	Fort Mott loamy sand, 0 to 5 percent slopes	616.33	1.49	S
GabB	Galestown sand, 0 to 5 percent slopes	1486.39	3.59	N/C
GamB	Galloway loamy sand, 0 to 5 percent slopes	37.64	0.09	N/C
HbmB	Hammonton loamy sand, 0 to 5 percent slopes	16.27	0.04	S
HboA	Hammonton sandy loam, 0 to 2 percent slopes	13.38	0.03	P/S
MakAt	Manahawkin muck, 0 to 1 percent slopes, frequently flooded	510.54	1.23	Н
MamnAv	Mannington-Nanticoke complex, 0 to 1 percent slopes, very frequently flooded	53.90	0.13	N/C
MbrB	Matapeake silt loam, 2 to 5 percent slopes	16.32	0.04	P/S
MbrC	Matapeake silt loam, 5 to 10 percent slopes	117.50	0.28	S
MbuA	Mattapex silt loam, 0 to 2 percent slopes	359.93	0.87	P
MbuB	Mattapex silt loam, 2 to 5 percent slopes	877.01	2.12	P
MutA	Muttontown sandy loam, 0 to 2 percent slopes	617.65	1.49	N/C
OTKA	Othello and Fallsington, and Trussum soils, 0 to 2 percent slopes	659.07	1.59	Н
OTMA	Othello, Fallsington, and Trussum soils, 0 to 2 percent slopes	4577.67	11.04	Н
PEEAR	Pedricktown Askecksy, and Mullica soils, 0 to 2 percent slopes, rarely	834.38	2.01	Н
PHM	Pits, clay	5.43	0.01	N/C
PHG	Pits, sand and gravel	70.99	0.17	N/C
SacA	Sassafras sandy loam, 0 to 2 percent slopes	24.81	0.06	P
SacB	Sassafras sandy loam, 2 to 5 percent slopes	1965.98	4.74	P
SacC	Sassafras sandy loam, 5 to 10 percent slopes	547.71	1.32	S
UddfB	Udorthents, dredged fine material, 0 to 8 percent slopes	11.97	0.03	N/C
WATER	Water	9149.27	22.07	N/C
WoeA	Woodstown sandy loam, 0 to 2 percent slopes	1120.94	2.70	N/C
	TOTALS	14,606.95	100.00	

Source: NRCS.

 $\label{eq:problem} P = Prime\ Farmland, S = Statewide\ Importance, P/S = Prime\ Farmland\ and\ Statewide\ Importance, H = Hydric\ (part\ of\ Not\ Classified),\ N/C = Not\ Classified$

Alloway's Master Plan contains extensive information on natural resources and soils. Because the Township is largely undeveloped, the Master Plan places considerable emphasis the on analysis of physical characteristics and the suitability of possible types of development according to environmental criteria. The Master Plan makes extensive use of the Soil Survey of Salem County in its recommendations for future development in the Township.

A comparison of classification maps prepared by the United States Natural Resources Conservation Service to the local Land Use Map indicates that virtually all of the active farms in Alloway Township are located within areas identified with productive agricultural soils. There are nine soil classifications that exhibit uniquely high productivity for crops, and seven of the nine soils are Class 1 or Class 2. Two soils are of Local Importance.

Table 1-5
Comparative Soils Classification for Farmland

Soil Type	Sum Acres	Percent of Municipal Land	Twp. Percent of County Land*
Prime	7,249	76.7	3.4%
Statewide Importance	1,637	17.3%	0.8%
Unique	131	1.4%	>1%
Not Prime Farmland	435	4.6%	>1%
Total	9,452	100.0%	4.2%

Source: NRCS.

1-4.5 Climate, Water Resources and Irrigation

Climate -

Due to its southerly location, its many miles of frontage on the Delaware Bay, and its site as part of the southern New Jersey peninsula Alloway Township experiences a relatively mild climate. The modifying influence of the Atlantic Ocean and the Gulf Stream tempers the climate of the region and affords its inhabitants longer summers and milder winters than inland regions of similar latitude. In fact, the entire area of southern New Jersey is distinguished by its lack of extremes. While it has a four season climate, the large nearby bodies of water tend to retard the seasons. An average annual temperature of 54° F. ranks the area high in the state. Mean seasonal temperatures within the county vary from 2° to 6°. The lowest temperature recorded is 8° below zero and has occurred both in January and February. The highest temperature recorded is 104° and had occurred in both July and August. The average annual temperature ranges from about 56° Fahrenheit to about 52°. Average monthly high temperature reaches approximately 77° in July; the average low point is 17° and occurs in January.

There is some variation in the length of the growing season in different parts of the county, but the average length is 191 days. This is considered a fairly long season which enables the farmers to make very early plantings in the spring and to rely on crops maturing late in the fall. The average date of occurrence of last killing frost in spring is April 16; however the latest recorded frost was May 29. The average date of the first occurrence of killing frost in fall is October 24. The latest recorded killing frost was December 22.

From several standpoints, the precipitation aspects of the climate are of more concern than those of temperature. Salem County is well-watered by most standards, but it is still among the drier counties of New Jersey. Rainfall during an average year ranges from about 42" in the south to 45" in the north. A 44" average annual precipitation rate, however, ranks Salem fairly close to the general average for the state. In the wettest year on record, the county had an average precipitation of 61", 17" more than normal; during one of the driest years on record (1964), the county received only 32" of rainfall. Even in the driest year, however, there seems to be an ample supply of water below ground. In this sense, the county is fortunate that its source of water is underground aquifers rather than surface bodies which are more affected by reduced rainfall. The monthly pattern of precipitation demonstrates the relative uniformity of precipitation throughout the year, with the slightly higher values occurring during the summer months. There is a primary late summer

maximum of precipitation and two secondary maxima, one in the fall and another in (early) spring.

Precipitation data reflect the late summer maximum characteristic of the Atlantic Coast and are traceable to hurricanes and tropical storms. Some difference between July-August precipitation at different locations within the county may be attributed to summer thundershowers at interior locations as opposed to "cool" bayshore locations. The snowfalls are usually light, and the snow generally melts quickly. Precipitation over the years, nevertheless, when compared with many parts of the United States, has normally been spread fairly evenly throughout the year. However, exceptionally sandy conditions coupled with several drought periods occurring during the growing season have led to local growers to rapidly expand irrigation facilities.

Prevailing wind directions in the county are generally from the north or northeast in the late fall, winter, and spring months and from the southeast, south, or southwest in the summer and early fall months.

The average precipitation rate in New Jersey is 44 inches a year and, despite some minor variation, all parts of Alloway Township are near this amount. Some farmers rely solely on precipitation to nourish crops during the growing season. Others depend on either surface or groundwater to meet their water needs.

Water Resources -

Alloway Township is within Watershed Management Area 17 (WMA 17), as designated by NJDEP, which includes the Cohansey River, the Maurice River, and the Salem River, as well as others.

The principal aquifers underlying Alloway Township are the Kirkwood- Cohansey aquifer system, the Wenonah-Mount Laurel aquifer, the Englishtown aquifer, and the Potomac-Raritan-Magothy (PRM) aquifer system. The aquifers are recharged directly by precipitation in outcrop areas, by vertical leakage through confining layers, and from surface-water bodies. Alloway lies wholly within the outcrop area of the Kirkwood-Cohansey, which is a large unconfined aquifer composed of clay, sand, and quartz of fine to coarse grain size. Depths range from 20 to 350 feet moving from the western side of South Jersey towards the southeast and the Atlantic coast. The water is of good quality and is utilized by Alloway Township residents for their drinking water. Most farmers in Alloway who irrigate land from wells are tapping this aquifer for their irrigation water.

Irrigation-

For Salem County's farmers, access to water is critical. The amount of land that requires irrigation has increased by more than a third (37%) over the last ten years. Water allocation is a serious issue for farmers throughout the County. Although some farmers utilize surface water for irrigation, the majority pump from aquifers. New rules regulating water allocation permits are expected to increase the cost of obtaining a permit for agricultural purposes. Also, the designation by NJDEP of Salem County as an emergency drinking water supply source for the state in its Water Supply Plan has the potential to further stress water supply that otherwise would be available to farmers.

There are various ways to irrigate a farm. A farm pond may be dug to capture surface water from the surrounding area. The pond may also tap groundwater if the water table is close enough to the surface. Another method is to withdraw water from a stream, especially for irrigating land near the stream. Drilling one or more wells and pumping from groundwater is a more costly, but frequently used, method. Irrigation methods are also variable, with sprinklers distributing water in a variety of ways. Center point systems represent a common type of overhead irrigation. Drip irrigation relies on watering the subsurface and is the most efficient in water use.

Table 1-6
Water Certifications and Registrations – Alloway Township

Program Interest ID	Program Interest Name	Activity Number	Activity Type Description	Effective Start Date	Expiration Date
SA0005	Hitchner Farm	AGC040001	Modification	10/1/2004	6/30/2013
SA0036	Coleman Farm	AGC040001	Renewal	10/1/2004	6/30/2013
SA0165	Coleman Farms	AGC040001	Renewal	11/1/2004	6/30/2013
SA0108	Mehaffey Farm	AGC040001	Renewal	1/1/2005	6/30/2013
SA0101	McAllister Farm	AGC040001	Renewal	3/1/2005	6/30/2013
SA0086	Haskett Farm	AGC050001	Renewal	3/1/2006	6/30/2013
SA0106	Coleman Farm	AGC050001	Renewal	4/1/2006	6/30/2013
SA0034	Coleman Farm	AGC050001	Renewal	6/1/2006	6/30/2013
SA0190	Ian Baitinger Farm	AGC060002	Minor Modification	7/27/2006	6/30/2013

SA0181	Carl Mehaffey Nursery	AGC040001	Modification	9/1/2006	6/30/2013
SA0063	Roork Farm	AGC080001	Renewal	5/1/2008	6/30/2013
SA0064	Haluska Farm	AGC080001	Renewal	9/1/2008	8/31/2013
SA0069	Robert Turner	AGC080001	Renewal	9/1/2008	8/31/2013
SA0182	Massey Nursery	AGC080001	Renewal	10/1/2008	9/30/2013
SA0193	Heil Farm	AGC070001	New	12/1/2008	11/30/2013
SA0094	Coleman Farm	AGC080001	Modification	2/1/2009	1/31/2014
SA0180	Coleman Brothers Farms	AGC090001	Modification	121/2009	11/30/2014
SA195R	Don English Nursery	AGR080001	New	5/16/2008	

Source: NJDEP Bureau of Water Allocation, April 2010



Irrigating cropland by sprinkler requires supply rates as high as 500 gallons per minute (gpm) per acre. Drip irrigation requires three to seven gpm per acre. Farm ponds can lose 40 to 60 percent in volume through evaporation, so a farm pond requires roughly four acres of upland watershed to supply one acre-foot of usable water per year.

Water Allocation rules of the NJDEP require that farmers obtain a water use registration or certification to withdraw surface or groundwater in large quantities for agricultural, horticultural, or aquaculture use. If an applicant has the capacity to divert and/or withdraw 100,000 gallons per day (equivalent hydraulically to 70 gallons per minute) but does not need to do so, a water use registration is required. If that amount or above is actually proposed to be withdrawn, the applicant must obtain a water use certification, which lasts for five years. The forms for applying for these usages are submitted to the Rutgers Cooperative Agricultural Extension Agent in the County Extension office and are forwarded to NJDEP Bureau of Water Allocation. Annual reporting of usage is also a requirement. The program includes the right to construct, repair, or reconstruct dams or other structures, the right to divert water for irrigation, frost protection, harvesting, and other agriculturally related purposes.

It is becoming more difficult to obtain permissions for water withdrawals, so it is important to keep current certifications active and not allow them to lapse. Competition from other land uses and strict environmental regulations are leading to reduced water diversions for agriculture, which is a source of concern to farmers.

Irrigation has become more critical to farmers in the fresh vegetable market. The state's Term Preservation Program and federally-funded conservation programs provide a much-needed funding source for the purchase of center pivot and other types of irrigation equipment.

Table 1-7
<u>Irrigated Acreage in Alloway</u>

Tax Year	Field Crops	Fruit	Ornamental	Vegetable	Total
2017	1,017	-	478	377	1,872
2008	454	0	422	210	1086
2005	399	0	433	41	873
2001	284	0	118	281	683
1991	111	0	21	0	132
1984	NA	NA	NA	NA	NA

Source: NJ Farmland Assessment Survey

1-4.6 Farmland Assessment Statistics and Trends

The Farmland Assessment Act of 1964 established a system of differential property taxation for farmlands, woodlands and wetlands in New Jersey. This initiative recognized that these natural lands and working landscapes that demand very little in public services were being pressured by rising property taxes into higher intensity land uses. The significant reduction in the rate of loss since 1964 of agricultural land described in the previous section of this report can be attributed largely to the Farmland Assessment Act. The Act requires that landowners apply for this preferential property taxation annually through their municipal tax assessors, enabling detailed data analysis at the local and county level.

In Tax Year 2005, according to the Salem County Tax Board County Summary, Alloway ranked fourth in the County for total land devoted to agricultural use. Alloway was fifth in acres of cropland harvested, first in cropland pastured, and third in permanent pasture. The total assessed value in all tax classes was nearly \$180 million. In 2017, the Township was ranked fourth in the County for total land devoted to agriculture.

In the 2006 Tax Year, nearly 72 percent of the Township was assessed farmland or woodland, involving 431 farmland-assessed parcels. Approximately 7,350 acres were harvested and more than 1,500 are in permanent pasture.

According to farmland assessment data for tax year 2008, there was a total of 13,305 acres devoted to agricultural or horticultural uses. (Refer to Table 1-8) The majority of this acreage (55%) is harvested cropland. Within this major category the top field crops harvested were soybeans (24%), corn for grain (20%) and hay (19%). The difference between total farmland assessed property (13,425 acres) and the acreage devoted to agricultural or horticultural uses is attributable to farm residential use, woodlands and wetlands. In 2017, 13,678 acres were classified as agricultural use.

The average-sized farm operation for Alloway is not available, but it is not expected to be significantly different than the 127-acre average for a Salem County farm, as cited by the 2007 Census of Agriculture. The median-sized county farm reported in that year at 28 acres is considerably less than the 40- acre median reported in 2002.

Considering the data for the years noted, land devoted to agricultural use has increased by 1,728 acres between 1984 and 2017. Overall there have been slight increases in the cropland harvested and woodlands, while pasture has decreased.

Table 1-8
Alloway Township
Farmland Assessment Tax Records

Tax Year	Cropland Harvested	Cropland Pastured	Permanent Pasture	Unattached & Attached Woods/Wet.	Active Agriculture*	Total Ag Use
2018	7,814	318	1,305	4,241	9,437	13,678
2008	7,328	556	1,297	1,863	9,181	13,025
2006	7,348	754	1,221	3,942	9,323	13,349
2005	7,228	704	1,127	3,695	9,059	12,859
2001	7,610	678	1,489	3,842	9,777	13,717
1991	7,236	585	1,796	2,692	9,617	12,308
1984	6,989	600	1,558	3,101	9,147	12,250

^{*} Active Agriculture includes Cropland Harvested, Cropland Pastured, and Permanent Pasture

Source: NJ Farmland Assessment Survey 2017/TY2018

Chapter 2 - Agricultural Industry Overview

2-1 Trends in Market Value

Data on market value of agricultural products sold is available from the US Census of Agriculture on the county-level only, and so specific data for Alloway Township is not available. Market prices drive crop choices and animal production. As in much of New Jersey and Salem County, this has moved production away from dairy and into field crops, hay, sod, and ornamental nursery.

While there are no specific numbers available for Alloway Township, the County's numbers are a good indicator of product value in this municipality.

The market value of agricultural products sold in Salem County in 1982 was valued at \$41,164,000, compared to a 2007 value of \$72,522,000. The market value in 2017

was \$102.3 million. The average per farm was estimated to be \$63,524 in 1982, \$96,310 in 2007, and \$131,040 in 2017.

While these increases may seem significant, consider the cost-of-living increases over that 20-year period. The difficulty remains that farmers too often buy at retail and sell at wholesale. This condition accentuates the importance of value-added products and direct marketing. Yields change with efficiency of production, pricing, and market forces. For example, grain production and pricing has been affected by the shortages of fuel.

2-2 Crop Production Trends

Over the decades, there has been a shift in certain farming operations. The changes in Alloway are similar to the changes elsewhere in Salem County. The numbers of dairies and chicken flocks have decreased, as well as small livestock counts. Fresh vegetable production has decreased, and acreage devoted to nursery, hay, corn, and processing vegetables has increased.

According to the tax year 2005 Farmland Assessment County Summary, Alloway Township ranked No. 1 in pulpwood production. It is the only township to record production of pulpwood. The amount of pulpwood increased significantly to 183,461 cords in tax year 2008.

Alloway also is a high producer of board feet of timber, producing 21,124 feet in 83/84, 49,692 feet in 1991; 19,995 in 2001, 2,875 in 2005, and 39,560 in 2009. In Tax Year 2005, Alloway ranked first in Equine acreage, Hay other than Alfalfa, Trees and Shrubs, Cords of Fuel Wood, and Pulpwood. Alloway ranked second in White Potato acreage, Christmas trees, and Head of Beef Cattle, Equine, and Sheep.

Farmland assessment for tax year 2018 indicates that the Township has shifted away from pulpwood to production of timber and fuel wood. In 2017, the Township produced 262,620 board feet of timber products (71% of the County total), and 20 percent of the fuel wood produced in the County.

By virtue of its smaller size and the vast acreage of woodland, Alloway ranks 4th in total land devoted to agriculture. Expectedly, the Township does not rank highest in the production of acreage devoted to vegetable and field crops.

Using farmland assessment data, it is possible to estimate the market value of agricultural production at the Township level. Assuming Alloway has 11% of the total farmland in the county, and considering the 2007 Agricultural Census market value of agricultural products sold, results in a Township value of approximately \$8 million. Applying the same assumptions to the County's market value in 2017 results in an estimated value of agricultural products sold in the Township of \$11.3 million.

According to the 2007 Census, top crops in terms of acreage in the county are: soybeans for beans, corn for grain, forage (land used for hay, haylage, grass silage and greenchop), vegetables harvested for sale, and wheat for grain.

Table 2-1
<u>Acreage Summaries – Alloway Township</u>

Tax Year	Corn (Grain)	Corn Silage	Alfalfa	Hay Other	Soybeans	Total Fruit	Cords Fuelwood Pulpwood	Total Veg.	White Potatoes	Equine	Nursery Sod, Trees
2019	1,402	120	348	1,145	3,179	5	659	733	218	13	615
2008	1,810	402	866	1,295	1,042	8	183,461	591	103	240	809
2005	4,395	485	799	1,578	1,391	9	30,424	377	144	105	669
2001	1,280	283	749	1,849	1,499	3	373	982	287	98	668
1991	1,089	526	930	835	2,102	5	397	741	234	NA	347
1984	1,448	706	781	461	1,854	1	632	739	254	NA	163

Source: New Jersey Farmland Assessment - County Summaries

Table 2-2 Numbers of Farm Animals – Alloway Township

Tax Year	Beef Cattle	Mature Dairy	Young Dairy	Ducks Geese	Equine	Fur Animals	Sheep	Meat Chickens	Laying Chickens	Swine
2018	785	2	36	204	246	4	147	81	431	30
2007	668	374	134	63	367	5	204	108	239	14
2005	673	364	168	171	409	22	245	61	146	34
2001	839	522	341	249	374	27	361	130	157	15
1991	641	969	553	580	310	40	285	249	305	31
1984	664	1021	588	460	302	0	380	215	538	168

Source: New Jersey Farmland Assessment County Summaries.

2-3 Activities Supporting Agriculture

A number of factors are involved in maintain farming as a realistic and profitable livelihood. Product sales cost must be higher than production cost, and the cost to transport product, buy and maintain equipment and access to local markets all impact the ability of farmers to remain in business.

Agriculture benefits from assistance and support from numerous state, county and local agencies dedicated to the continued growth of agriculture. These include efforts for economic development at the State level, as well as SADC's Farm Link Program, Rutgers University facilities and Rutgers Cooperative Extension. Please refer to the Appendix for a complete listing of local and regional agricultural support services and suppliers.

Processing facilities and grain terminals have dwindled over the years, requiring farmers to truck their crops greater distances. Some vegetables are hauled as far as Florida. Alloway Township farmers ship potatoes and carrots to Campbell's Soup in North Carolina, carrots to F&S Produce in Rosenhayn, Cumberland County, and tomatoes to Violet Packing in Williamstown, Gloucester County.

The Vineland Produce Auction, within 30 minutes of Alloway, is the largest, oldest, continuous auction house in the country. This cooperative consists of hundreds of member farmers and facilitates the buying and selling of agricultural commodities throughout the season. The auction handles thousands of individual transactions

during the average growing season, from early April to late November/early December, which amounts to millions of packages. Farmers taking fruit and vegetables to the auction also have the advantage of cold storage on site.

In 2008, roughly 4,700 farmers markets were operating in the U.S., selling over \$1 billion of farm-fresh products to American consumers. These numbers continue to rise each year as vendors and consumers take advantage of the growing benefits and opportunities that farmers markets provide.

In September of 2009, the Rutgers Food Innovation Center released the findings of a study entitled "New Opportunities for New Jersey Community Farmers Markets". This report should prove highly valuable to those involved, or looking to become involved, in community farmers markets, whether in a vendor or market management position. Information is provided for vendors seeking to understand the financial and time commitment they will be required to make, revenue estimates they might expect and what sort of products consumers are expecting to see at a market. Managers of community farmer's markets can glean information regarding the process of starting a market, vendor fees, market promotion, creation of bylaws, vendor management and much more.


With nearly 43% of its land under active farm cultivation, Salem County is known as "The Garden Spot of the Garden State." Since colonial times, farming and agriculture has been the economic mainstay for most of Salem County.

Agritourism is quickly developing into a large part of the tourism industry and is believed to soon become one of the largest sectors of tourism. Salem County is the logical choice for agritourism featuring:

☐ farmers markets	□ honey & hive products	□ hunting farms
□ roadside farm markets	□ wineries	\square u-cut Christmas trees
□ u-pick farms	\square fairs, food & fall festivals	□ autumn corn mazes
□ community supported farms	☐ sheep/alpaca products	□ gardens & arboretums
□ organic farms	□ aquaculture	$\ \square$ nurseries/garden centers

The **New Jersey Conservation Foundation** sponsors a portion of the Discover Salem County website to promote agritourism. This website - http://www.salemcountyagritourism.com/ - contains listings of the various places of interest to the new Salem County tourist – the agritourist.

Existing farmer's markets in Salem County include Cowtown, Salem City and Woodstown. Cowtown operates two days a week year-round, and the Salem City



Farmers Market utilizes the sidewalks on Broad Street on Thursdays throughout the summer. The Woodstown Farmers Market runs May thru October and is sponsored by the Woodstown-Pilesgrove Business Association. This market feature fresh fruits and vegetables grown locally on Salem County farms, musical entertainment by local musicians and food provided by local vendors.

There are increased grain storage capacities on farms, and commercial cold storage is available within 30 minutes of Alloway. The Perdue Grain Receiving Facility in Bridgeton is the largest in the state. Other grain markets are in Maryland, Delaware, Eastern Pennsylvania, and small feed store operations. Please refer to Appendix A-1 for a complete listing of agricultural support services.

The SADC's Farm Link Program⁸ is a resource and referral center for new farmers, as well as established farmers seeking access to land and farming opportunities, landowners seeking farmers, and farmers working on estate planning and farm transfer plans. New Jersey is just one of several states across the country that has a Farm Link program. Others in the Northeast include Pennsylvania and New York. The program is linked with the National Farm Transition Network, whose goal is to support efforts that foster the next generation of farmers and ranchers. According to its website, the Farm Link Resource Center focuses on:

- New farmers looking for land and opportunities to gain experience and get started;
- Established farmers looking for land to expand;
- Farmers and landowners looking to lease, sell, or make some land available for farming;
- Retiring farmers who would like to ensure their land stays in agricultural production, but have no family members who want to continue to farm;
- Farmers looking to fill farm manager or apprenticeship positions, or to mentor a new farmer;
- Non-profit organizations, municipalities, and counties looking for farmers for farmland they have bought and preserved; and
- · Farmers working on intergenerational farm transfers.

_

⁸ www.state.nj.us/agriculture/sadc/farmlink

Rutgers New Jersey Agricultural Experiment Station (NJAES) Cooperative Extension helps the diverse population of New Jersey adapt to a rapidly changing society and improve their lives and communities through an educational process that uses science based knowledge. Through science-based educational programs, Rutgers Cooperative Extension enhances the quality of life for residents of New Jersey and brings the wealth of knowledge of the state university to local communities. The Green Pages Agricultural Resource Guide found at the following address provides a wealth of information related to Agricultural Associations, Contacts and Programs, Providers. Information and Resources. Markets and Service http://salem.rutgers.edu/greenpages/index.html

2-4 Other Agricultural Related Industries

There have been discussions regarding development of an ethanol plant in the tri-County region, which would open up new markets for fuel crops and opportunities for complimentary support businesses. There has been interest expressed about building a bio-diesel plant in the County, as well. Similar plants are being proposed for Delaware.

Seabrook Brothers, one of the largest vegetable processors, contracts in Salem County. Dairy farmers can sell directly to Cumberland Dairies in Cumberland County. Pappas in Upper Deerfield, once a fresh products processing plant, now is a reprocessing facility.

The Rutgers Food Innovation Center is a unique business incubation and economic development accelerator program, which provides business and technology expertise to startup and established food companies in the mid-Atlantic region, and utilizes its outreach capacity to reach food and agribusinesses throughout the world. This program provides assistance in business development, market research, product and process development, workforce development and training, regulations and compliance support, and quality assurance and food safety systems. The food center, one of 10 USDA-certified Agricultural Innovation Center Demonstration Programs in the nation, already has helped more than 1,000 companies create new food products. By 2012, its client companies are projected to create 1,000 new jobs and bring in \$200 million in new revenue.

The Salem Port supplies shipping services and supports businesses in Salem County including Mannington Mills, Anchor Glass and the South Jersey Farmer's Exchange.

Food products are noted as being among the principal cargo shipped through the port terminal.

Agri-tourism, hunting, bird watching, and other such opportunities also provide an income-stream for participating farmers. Several well-known private hunting preserves are located in the County.

Chapter 3 - Land Use Planning

3-1 Municipal Master Plan

The Township's first master plan – <u>Comprehensive Development Plan</u> - is dated September 1975. This plan addresses all aspects of community development and includes a series of recommendations that focus on land capability and environmental constraints. It does not, however, include a farmland preservation element. The Township has amended and reexamined its master plan on several occasions, most recently in December 2016.

The master plan addresses future land use, transportation and community facilities. Because the Township is largely undeveloped, considerable emphasis is placed on analysis of physical characteristics and the suitability of possible development according to environmental criteria. The 1975 Master Plan identified environmental and carrying-capacity constraints to development in the Township. Implementation of a 3-acre minimum lot size was considered as an interim measure to alleviate pressure to develop prime agricultural areas. Although a minimum of 3 acres is required for development within the Rural Residential district, and 2 acres in the Low Residential district, the Agricultural zone minimum lot size remains one (1) acre. Information regarding the Township's zoning districts is included in Table 3-1 and Table 3-2.

Features of this plan relevant to this analysis include a recommendation for advancing historic preservation, and twelve planning goals. These goals seek to retain community assets, resolve existing problems, and prevent additional land use problems and detrimental development. The following goals from the 1975 plan are particularly relevant to this Farmland Preservation Plan:

- Goal 1 Preserve (enhance) farming operations on prime agricultural land.
- Goal 2 Retain the Township's rural character and environment.
- Goal 3 Sustain and improve the Township's tax base.
- Goal 4 Identify and preserve the historic sites in Alloway.
- Goal 5 Maintain and raise residential values by preventing the introduction of incompatible uses, requiring development standards, and preserving the natural beauty of the Township.
- Goal 6 Provide for an adequate and diversified housing supply in attractive neighborhoods.
- Goal 7 Revitalize and reinforce the identity of the Village.

Goal 8 – Provide for adequate community facilities, particularly future water supply and sewerage.

Goal 12 – Encourage active and viable commercial areas.

Preservation of wildlife habitat and open space areas, although not specifically indicated in the master plan, is recognized as a legitimate goal in Alloway Township. When considered collectively, these goals will maintain critical aquifer recharge areas, provide corridors for wildlife, and retain other important habitats including grasslands, scrub and hedgerows.

Although the Township has been confronted with myriad challenges to the master plan's vision over the past 35 years, the community's goals have persevered. These master plan goals have been evaluated and re-adopted by the Township in conjunction with each of the five master plan reexaminations since adoption of the original master plan in 1975.

Concern with increased development has prompted the Township to adopt revisions to the zoning code and evaluate alternative means of meeting the plan's goals. Adoption of a Right to Farm ordinance (1981) and agricultural buffer ordinance in 2006 are intended to encourage agriculture and maintenance of the rural landscape. A cluster development ordinance was adopted in 2001 with the express purpose of permanently preserving agriculture, open space and natural features. The Township also evaluated the use of transfer of development rights (TDR) as part of a joint study with Quinton and Elsinboro in 2006. Although in favor of the TDR concept, the Township concluded that implementation under the current regulatory framework was not feasible.

The Township's Land Use ordinances codified as Chapter 75 were initially adopted in 1977. The Zoning Map originally dated January 18, 1977 and last revised February 2007 illustrates the location of the Agricultural, Rural Residential, Low Residential, Medium Residential, and High Residential, Commercial, and Public districts. Table 4-3 indicates a total of 19,684 acres of the Township are within the County ADA. The location of the Historic Preservation overlay zone is also illustrated on the Zoning Map. The Zoning Map and the Schedule of District Regulations for each district is included the Appendices.

Table 3-1 **Zoning District Overview**

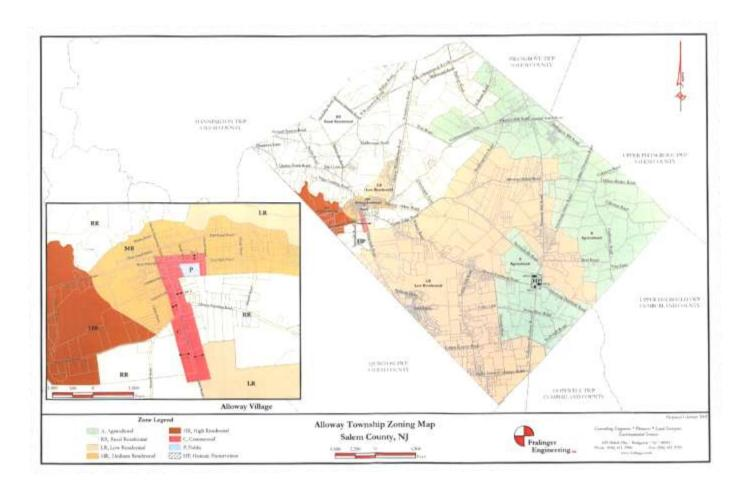
	Minimum	Minimum	Minimum	Minin	num Yar	ds (ft)	Maximum	Maximum
Zone	Lot Area	Lot Width (ft)	Lot Depth (ft)	Front	Rear	Side	Height (ft)	Lot Coverage (%)
Ag	1 Acre	150	200	40	50	25	45	15
HR	1 Acre	150	200	40	50	25	35	15
LR	2 Acres	200	200	40	40	25	35	20
MR	18,000 SF 24,000 SF	90 120	150 150	30 30	30 30	15 10	35 25	20 20
RR	3 Acres	200	200	40	50	25	45	15
C	12,000 SF	75	125	40	20	20	35	30
P	12,000 SF	75	125	30	30	15	50	30

Source: Alloway Township Land Use Code (Chapter 75)

Table 3-2
Acres by Zoning District

Zone District	Symbol	Permitted Density (Dwelling Units/Acre)	Acres
Agricultural	A	1.0	6,330
Rural Residential	RR	0.3	6,647
Low Residential	LR	0.5	8,180
Medium Residential	MR	2.4	164
High Residential	HR	1.0	334
Commercial	С	3.6	44
Public	P	N/A	3
Total Acreage	N/A	N/A	21,703

Map 6
Alloway Township Zoning Map



According to the 2007 TDR study9,

There are 434 parcels available for development (not preserved or public land) in the Agriculture district. Of these, 44 are over 50 contiguous acres, comprising over three thousand acres of farmland. Even with a conservative infrastructure percentage of 25% that leaves 1800 easily developable units. And this scenario does not take into account the ability of determined developers to assemble smaller parcels of land packages for development.

The 2016 Master Plan Reexamination report provides the most recent analysis regarding realization of the master plan goals. This report evaluates the master plan's goals and objectives relative to the community's vision, increased development,

⁹ Ibid. Page 12.

public sewerage, affordable housing and TDR. Input during the master plan review demonstrated that the public is primarily concerned with preservation of agriculture and continuation of a rural lifestyle. The major finding of this report is that the development regulations need to be strengthened to sustain the historic goals of the master plan.

The 2006 Master Plan Reexamination report contains the following specific recommendations relevant to agriculture:

- 1. Amend the ordinance to allow "farm business" as a conditional use in the Agricultural district. Ordinance adopted September 15, 2007.
- 2. Amend the minimum lot size requirements to at least two acres in the Agricultural district, two acres in the Low Residential district, and three acres in the Rural Residential district. Ordinance adopted September 15, 2007 implemented LR and RR recommendations.
- 3. Change "preserve" to "enhance" in Goal 1 and add a Farmland Preservation element to the master plan. Accomplished by this Farmland Preservation Plan.
- 4. Review and modify the cluster development ordinance to set a 5-acre lot size (from 15 lots) as the trigger for this ordinance. Introduce noncontiguous cluster to encourage development in the Village. Require yield plans and clustering studies for development in areas designated for agricultural preservation or identified as environmentally sensitive. Trigger revised to 4 acres in the Ag and LR zones, and 6 acres in the RR zone, and yield plan required by September 15, 2007 ordinance.
- 5. Update the zoning ordinance including the cluster provisions consistent with the Township's Open Space Inventory to maintain large contiguous areas of farmland and other open lands. Considered in conjunction with Item 4 above.
- 6. Identify at least two locations where limited neighborhood commercial uses can be permitted as part of a *smart growth* mixed use cluster consistent with the State Plan, thereby encouraging development within centers. Remains under consideration.
- 7. Obtain substantive certification from COAH. The certified housing plan should encourage cluster development and other measures to address

- affordable housing consistent with the Township's master plan. Petition requesting substantive certification has been filed with COAH.
- 8. Create a redevelopment plan encompassing the Village, Alloway Lake area and extending to Quinton border to encourage centers-based development consistent with the Smart Growth principles promoted in the State Plan. The Township proposed a Village center to accommodate a large percentage of its future development. This plan, however, was not accepted by the state.

Of all the recommendations contained in this reexamination report, establishment of an expanded Village Center embodies the greatest potential for converting the goals of preserving farmland and community character, and economic vitality into reality.

Table 3-3 Alloway Township - Zoning in ADA

Zoning District	Total Square Feet	Acres in District	Minimum Lot Size	Category
Agricultural	278,848,201	6,401	1.0 Acre	MED
Commercial	1,921,515	44	12,000 SF	SM
High Residential	14,249,933	327	1.0 Acres	SM
Low Residential	265,550,357	6,096	2.0 Acres	SM
Medium Residential	7,121,047	163	4,712 SF	SM
Public	145,962	3	12,000 SF	SM
Rural Residential	289,603,649	6,648	3.0 Acres	MED
Total		19,684		

Source: Salem County Farmland Preservation Plan (August 2008), Appendix 4-1.

3-2 State Plans

3-2.1 NJ State Development and Redevelopment Plan

The New Jersey State Development and Redevelopment Plan (the State Plan) is a policy guide to be used by state, regional, and local agencies to increase the consistency of planning efforts. Municipal, county, and regional plans may be reviewed by the State Planning Commission to evaluate consistency with the State Plan.

With the exception of the Village area, Alloway Township is designated entirely as Planning Area 4 Environmentally Sensitive Planning Area on the State Development and Redevelopment Plan Policy Map. The Village and its immediate environs are identified as a Proposed Village. The 1,404 acre Thundergut Pond Wildlife Manage Area and the 15,000 Burden Hill Forest are identified as Parks and Natural Areas. Refer to SDRP Policy Maps below.

The Proposed Village encompassed 462 acres including all the High Residential Zone, most of the Medium Residential Zone, most, but not all of the Commercial zone and parts of the Rural Residential and Ag zones. None of the Low Residential or Medium Development Zones were included. The residential neighborhood around the lake was excluded. Alloway did not accept this plan because it provided insufficient area for new development.

In recognition of the recently constructed sewer in the village area and in conjunction with its COAH obligation, the Township is re-evaluating village area zoning and may reconsider the benefits of centers designation.

The State Plan's intentions for PA4 are to:

- Maintain the Environs as large contiguous areas of farmland and other lands;
- Revitalize cities and towns;
- Accommodate growth in Centers;
- Protect the character of existing, stable communities, and
- Confine programmed sewers and public water service to Centers.

According to the State Plan, Villages demonstrate the following characteristics:

- Villages are compact, primarily residential communities that offer basic consumer services for their residents and nearby residents. Villages are not meant to be Centers providing major regional shopping or employment for their regions. This larger economic function belongs to Towns and Regional Centers.
- New Villages will comprise a small Core and collection of neighborhoods. In Fringe, Rural and Environmentally Sensitive Planning Areas, new Villages should, wherever possible, be surrounded by natural areas, farmland or open lands in the form of a greenbelt. New Villages should contain a commercial component in the Core capable of offering neighborhood-scale goods and services, such as are provided by a typical supermarket/shopping center. In addition, new Villages should offer certain public facilities (schools, branch library, post office), and small-scale commercial facilities (branch bank, professional offices). New Villages may offer a limited range of housing types, with an emphasis on a variety of small and medium lot single-family configurations, a small multifamily component, and an appropriate rental component. Accessory apartments are also desirable and appropriate.
- While new Villages are likely to continue to be designed largely in response to the requirements of automobile access, they can be distinguished from the surrounding Environs in several important ways. They represent more closely integrated units from a circulation perspective—movements are not systematically restricted through culde-sacs or other devices or funneled through a regimented functional hierarchy of local and through streets. Complete, safe, attractive and functional circulation networks for pedestrians and bicycles are provided, as well as for cars. This means that nonresidential uses are truly accessible to non-motorized modes of transportation, as well as to transit or para-transit services.
- Second, there is a community focal point, which is likely to be an
 important intersection, around which the commercial and civic
 components are organized, and which constitutes an appropriate pickup/drop-off location for flexible- or fixed-route transit, and car/van
 pooling. This is the Village Core, the focus of public activities and
 investments.
- Third, new Villages should be effectively linked to nearby Centers by way of regional bikeways, corridor transit or para-transit.

3-2.2 Agricultural Smart Growth Plan for New Jersey

The New Jersey Department of Agriculture issued an Agricultural Smart Growth Plan for New Jersey, last updated in April 2006, which focuses on five components: farmland preservation, innovative conservation planning, economic development, natural resource conservation, and agricultural industry sustainability. Within these categories are a total of thirteen specific objectives that are further broken down into specific strategies. Although the Plan is designed to target actions by the state, it includes background information on various techniques and measures that can be used by municipalities.

3-2.3 Salem County Farmland Preservation Plan

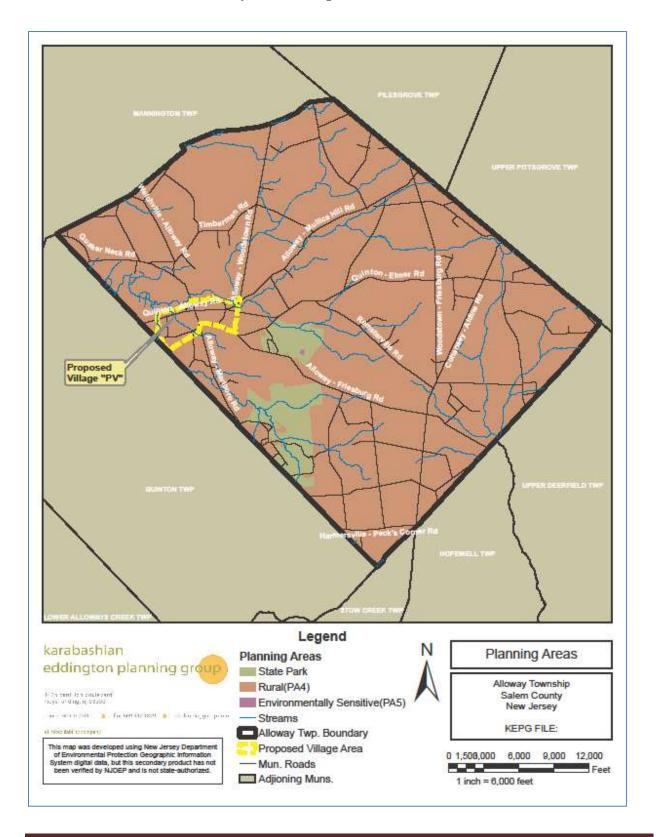
The Salem County Farmland Preservation Plan, published in 2007, is the official Salem County Farmland Plan. The plan provides data on farmland preservation in the county and describes the various programs that are available to the county and its municipalities for preservation. It also identifies measures and programs that support the farming industry within the county.

Policy Map of the
New Jersey State Development
And Redevelopment Plan
SALEM COUNTY

The Table of the Table

Map 7 NJSDRP Policy Map – Salem County

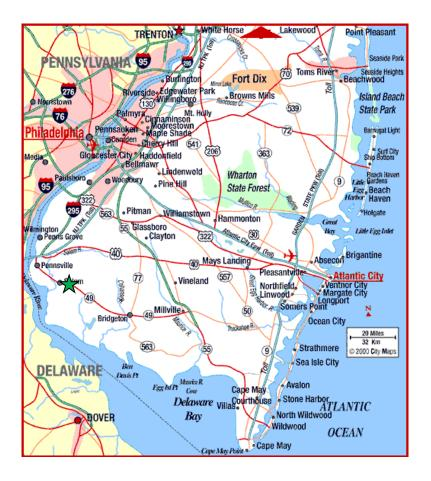
Map 8 Alloway Township – State Plan Detail



3-3 Current Land Use & Trends

Alloway lies less than one hour from Philadelphia. It is one hour to Atlantic City. The New Jersey Turnpike and the Delaware Memorial Bridge are easily accessible. The 'Regional Map' locates Alloway Township and the adjacent municipalities within regional context. There is a charming village center located along country roads with a general store, a K-8 public school, fire department and municipal building as well as 18^{th} and 19^{th} century houses. The few commercial establishments are located in and around the village.

Map 9 <u>Regional Map</u>



Alloway Township's 21,703 acres are basically rural, with less than 10% of the land developed. The Township consists of rolling farmland and substantial areas of forest, lakes and wetlands. Industrial and commercial land uses constitute just 3% of total land coverage. About one-fifth of the Township is wetland or open water.

Table 3-4
Alloway Township - Land Use/Land Cover

LU/LC Category	19	986	19	995	20	002	20	007
Loile Category	Acres	Percent	Acres	Percent	Acres	Percent	Acres	Percent
Agriculture	9,772	45.3	9,516	43.8	9,302	42.9	9,091	42.8
Barren	135	0.6	188	0.9	187	0.9	201	1.0
Forest	6,544	30.3	6,265	28.9	6,204	28.5	6,169	28.4
Urban	1,216	5.6	1,815	8.4	2,054	9.5	2,269	10.5
Water	258	1.2	295	1.3	266	1.2	292	1.3
Wetlands	3,665	17.0	3,623	16.7	3,689	17.0	3,679	16.9
TOTAL:	21,590	100.0	21,702	100.0	21,702	100.0	21,702	100.0

3-4 Sewer & Water

Alloway Township has historically relied on individual septic systems and private wells for water and sewer service. The village area has experienced considerable environmental problems with on-site septic systems due to soil restrictions and small lot sizes. Alloway and Quinton Townships received permit approval from NJDEP in August 2006 to construct sanitary sewerage facilities that will connect to the Salem Wastewater Treatment Plant. This new line will add 127,600 gallons of sewerage capacity per day for Quinton and Alloway Townships. The Salem plant is completing a significant facility upgrade which when completed will be capable of treating two to three million gallons of water per day — well beyond the city's current needs.

This sewer permit is specific in terms of allowable connections which in Alloway are limited to improved properties including 199 residential units, 425 church seats, fire hall, municipal building, 6,800 square feet of commercial and retail space, a service station and the elementary school. A permit modification to serve three additional residential lots was approved in January 2008. This system is expected to become operational in late 2009 or early 2010. Of the estimated \$4 million project, \$2.3 million was realized through a 40-year loan while \$1.7 million was grant funding from the U.S. Department of Agriculture.

Alloway Township has not fully investigated the potential use of small-scale wastewater treatment systems. The Township's Master Plan and Zoning Ordinance

permit the most intense development in the Village area. The Village is most appropriate for development since it contains most of the Township's essential services, fire hall, restaurants, businesses and recreation facilities. The Village has historically been recognized as the community's center and as noted above provides access to the only public wastewater treatment system available. The existing character of the Village and the Township's zoning are consistent with the State Plan's identity of this area as a potential village.

There is no public water service in Alloway. Homes and businesses rely on private wells for all their water needs.

3-5 Innovative Planning Techniques

Alloway Township has adopted various ordinances and policies as land use tools to protect and enhance its agricultural industry, preserve farmland, and maintain the rural character of the community. These include a dedicated tax and land use ordinances — right to farm, cluster development, agricultural buffers, dedication of recreational areas and stream corridor protection.

• A Dedicated Tax provides a dependable funding source for preservation. A maximum two cent per \$100 assessed value dedicated tax for farmland preservation was adopted in 2004 and increased by one cent in 2005.

Right to Farm regulations were adopted in 1981 to protect agricultural activities. The Township extends the right to farm on all lands zoned as general purpose agriculture defined by the regulations existing for poultry and turkey farms and "the keeping of farm animals, manure, or fertilizer." Six separate agricultural activities are acknowledged by the ordinance and may be conducted by the landowner at any time. The "Right to Farm" ordinance recognizes noises, orders and fumes existent in the agricultural industry excluding the use of carbide guns before sunrise and after sunset. It is recommended that the Township consider amending its right to farm ordinance to conform with recent developments related to mediation, mandatory disclosure and new definitions, including agritourism.

• Cluster Development is a provision that allows residential development to be clustered on smaller lots than the ordinance allows by-right, with the same number of units permitted as would be allowed under conventional development. Clustering involves a requirement to preserve a percentage of the site's land as open space or as farmland. Clustering protects farmland where development is inevitable and does so without the use of public funding. It does not reduce the number of residential units that are possible or direct their placement in planned growth areas, however. Clustering is not always a popular technique because of these factors and because density bonuses to encourage clustering have sometimes allowed too many additional units.

Section 75-48 of the Township Code contains mandatory cluster regulations that apply to all subdivisions involving four or more acres in the Agricultural, Low Residential zones; and to subdivisions in the Rural Residential zone involving more than six acres. This ordinance (adopted in 2001) will help preserve agricultural lands, and establishes standards governing lot requirements, landscaping, and open space. The ordinance also permits a density bonus to encourage the construction of affordable housing. Maximum lot size within the RR zone is 1.5 acres, and 1.0 acres in the Ag and LR zones. At least 50% of the net buildable area is required as open space. Agricultural open space is to be deed restricted. The final number of dwelling units is determined subject to septic suitability using the NJDEP nitrate dilution model. A copy of this ordinance is included in Appendix F.

Conservation Design and Lot Averaging are generally considered in conjunction with cluster development.

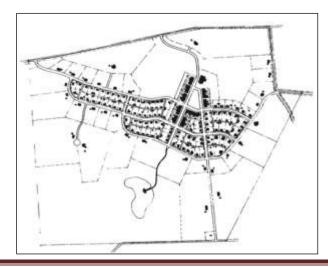
• Conservation Design is a form of site design that usually involves clustering, but that primarily requires careful analysis of the environmental resources and farming potential so that the housing layout is situated to protect these features. The Growing Greener model for conservation design, developed by planner and landscape architect Randall Arendt of the Natural Land Trust in Media, Pennsylvania, lays out a four-step process for such development. Key provisions are that the protection of open space/farmland is mandatory and that there must be at least 50 percent of open space/farmland retained. The number of

units that can be built is determined by the underlying zoning for the site, after primary non-buildable) and secondary resources are deducted from the land area calculation. The placement of the housing and deed-restricted open space/farmland is designed through an interactive process with the town. A key element is that the open space/farmland must link to other land areas rather than being isolated.

• Lot Size Averaging is a way to allow flexibility in lot sizes on relatively smaller parcels (about 10-20 acres) that are slated for subdivision and development. Like cluster zoning, flexible lot sizes can situate development to allow for the greatest conservation of resources. Alloway Township incorporated some of the advantages of this tool into its revised cluster zoning ordinance.

• Conventional Versus Cluster Development -



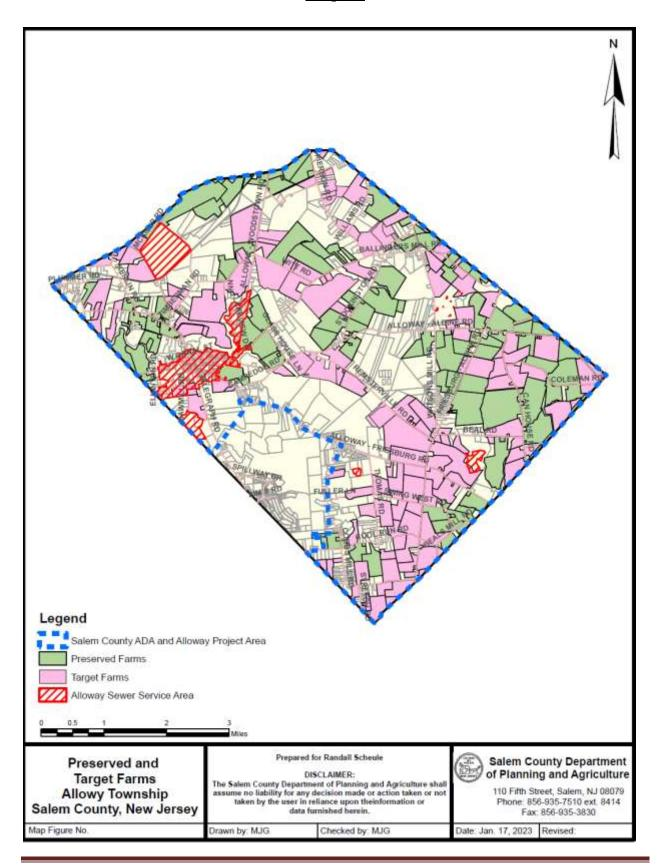


Clustering isparticularly appropriate in rural areas that wish to remain rural while accommodating additional growth. (Plans from Rural By Design by Randall Arendt, 1994.) The plan on the left illustrates conventional development pattern, in which uniform-sized large lots (typically 2.5 acres or greater) blanket an entire development

site, consuming all the land obliterating and the distinctive, natural features that made the site a special place. The small pond at the center is hidden behind private lots, off-limits to most residents. In contrast, cluster development plan below uses a greater variety of lot sizes (generally 1/4 to 1 acre in size) to accommodate the same number of units, while preserving substantial areas as open space. The pond is preserved as an accessible amenity, linked with roadways to a trail. As a result of more connections and linkages between streets, travel distances are shorter throughout the development. The sparse arrangement of homes along the main roads on the perimeter allows an attractive, unobstructed view of the development's rural surroundings.

- **Deed-restricted Agricultural Buffers** are required by Section 75-46.2 of the Township Code for major residential subdivisions and major site plans that abut active farmland. A 50-foot wide buffer is required where major development is proposed on lots that share a boundary with an active farm the ordinance requires this 50-foot buffer in addition to the established building setback requirements and contains very specific design standards for design, installation and maintenance of the buffer.
- Minimum Lot Size in the Agricultural Zone has been debated on several occasions. The minimum one (1) acre lot size in the Agricultural zone is intended to reduce the area converted from agricultural to residential use. An amendment to the ordinance in 2007 adopted language to permit generally accepted ancillary business practices on operating farms by adding a definition for "General Purpose Agriculture."
- **Dedication of Improved Recreational Areas** is required for developments containing more than 10 residential lots. Section 75-46.3 of the Township Code specifies the requirements for acceptable open space consistent with the Master Plan goals pertaining to the maintenance of open and rural character of the community.
- **Stream Corridor Protection** is enhanced by the provisions contained in Section 75-46.1 of the Township Code. This 2003 ordinance contains standards to regulate activity within stream corridor, and is intended to complement existing regulations in a manner that protects the Township's natural resources and rural character.

Map 10



- An Agricultural Advisory Committee has been established to develop a
 Farmland Preservation Element for the Master Plan, and to update the
 annual Planning Incentive Grant application. In conjunction with review of
 major development applications, the Planning Board should consider
 comments from the Agricultural Advisory Committee, particularly in
 regard to cluster development.
- Non-Contiguous Cluster Zoning allows a parcel to be preserved by transferring its development potential to a non-contiguous parcel. This technique, first authorized in 1996 by the New Jersey Municipal Land Use Law, allows a "sending area" parcel to be preserved as open space or farmland, and the "receiving area" parcel is allowed to be developed at a higher density than would otherwise be permitted. This technique is much simpler to administer than conventional TDR programs since it can involve as little as two parcels. Non-contiguous cluster zoning was considered in conjunction with other zoning revisions in 2007. This tool is not explicitly permitted by the Township's ordinances.
- Transfer of Development Rights (TDR) is a municipal planning and preservation tool used to protect agricultural, historic or environmental resources while accommodating the needs of development.

TDR is a realty transfer mechanism permitting owners of preservation area



land to separate the development rights of their property from the property itself and sell them for use elsewhere. Developers who purchase these "development credits" may then develop areas deemed appropriate for growth at densities higher than otherwise permitted. Once the development rights of a property are sold the land will be permanently restricted from further development.

TDR is an equity protection mechanism that, unlike traditional zoning, enables preservation area landowners to be compensated for reductions in development potential. When well-designed, TDR can provide benefits to landowners, developers and municipalities.

The transfer of development rights is a growth management tool that transfers development rights from one location, the preservation or sending area, to an identified growth, or receiving, area. Because developers purchase these rights, the private market provides landowner compensation, making the use of public funds unnecessary. Oftentimes, the purchase of development rights from a sending area grants the developer the right to develop at a higher density elsewhere. This provides incentive for developers to use the TDR option, which is usually voluntary. The State Transfer of Development Rights Bank allocates grants to municipalities for the costs that accrue from establishing such a program. Prior to 2004, this technique was only legally available in Burlington County and the Pinelands. The Statewide Transfer of Development Rights Act of 2004 has expanded this power to all of New Jersey's municipalities and counties, the only state in the country to do so.

The function of the State Transfer of Development Rights Bank is to support development potential transfers in municipalities that have adopted development transfer ordinances. Transfer of development rights banks function as a clearinghouse to connect credit sellers and purchasers and can be used as a buyer or seller of last resort when credit holders are otherwise unable to transfer them. As TDR is market-based, the actions of the bank must not impede private market transactions.

In New Jersey, municipalities that have established development transfer ordinances may use the State TDR Bank, establish their own transfer of development rights bank or use a county managed bank, if available, to facilitate transfers within their jurisdiction.

Located in, but not of, the State Agriculture Development Committee, the State TDR Bank functions under the direction of a 10-member board of directors. Under their guidance the major tasks of the State TDR Bank include:

- The purchase, or provision of matching grants for the purchase, of 80 percent of the value of development potential from properties within designated TDR sending areas;
- The provision of a financial guarantee with respect to any loan secured using development potential as collateral;
- The provision of planning assistance grants to municipalities to help cover the cost of preparing the planning documents required to enact viable TDR ordinances;

- Service as a development transfer bank for any municipality that has adopted a development transfer ordinance, or any county in which at least one municipality has adopted a development transfer ordinance; and
- The establishment and maintenance of a Development Potential Transfer Registry to record all development potential transfers.

Elsinboro Township, Alloway and Quinton Townships, are the recipients of two Smart Growth grants¹⁰ to prepare a multi-jurisdictional Transfer of Development Rights Plan. The "Feasibility Study for Inter-Municipal Transfer of Development Rights Program" study concluded that the grant's funding and timeline, as well as the situation of the participating communities, precludes the implementation of a full-fledged multi-jurisdictional transfer of development rights that is compliant with NJSA 40:55D-140.4a at this time. Ultimately, the planning process was utilized to raise the awareness of the Townships with regard to the possibilities of implementing Smart Growth measures, including transfer of development rights, in the face of increasing development pressure. The work of the grant demonstrated the difficulties of setting up a TDR program in an area where there is limited or no availability of public sewer and water.

This study does, however, provide a fundamental building block in the Townships' growth management strategies. It places the Townships in a strategic position to pursue a comprehensive TDR program when and if public sewer is extended, and if they so desire. During the course of this grant period, the communities discussed the benefits and obstacles to implementing TDR as a growth management strategy. Based on that public deliberation, the Planning Boards have decided to proceed cautiously, exploring their options for sending and receiving areas, both within the subject municipalities and across boundaries with other Salem County municipalities.

 Purchase of Development Rights (PDR) thus far has comprised the main strategy in farmland preservation in Salem County and in many areas across the State. The limitations of this approach are directly related to public funding. As the State and local jurisdictions are looking

¹⁰ New Jersey Department of Community Affairs Office of Smart Growth (Grants #03-7091-00 and #04-0241-01)

at their own budgets with increased scrutiny, funding for open space and farmland is weighed against other public needs such as schools and services. Funding is thus dependent upon strong and continuous taxpayer support. Winning this support at the polls can be a challenge even when general public sentiment is favorable, as Salem County Freeholders experienced when the open space referendum was defeated in November 2006.

According to the "Saving American Farmland: What Works" published by the American Farmland Trust (AFT), privately owned and managed farmland generates more in local tax revenues than it costs in services. Based on a number of studies by the American Farmland Trust farm, forest and open land more than pay for the municipal services they require, while taxes on residential uses consistently fail to cover costs. A summary of AFT's cost of community services studies indicates the following median cost per dollar of revenue raised to provide services for different land uses:

Land Use	Median Service Cost
Commercial/Industrial	\$.29
Farm/Forest	\$.31
Residential	\$1.11

Whereas both strategies have their strengths and weaknesses, TDR and PDR should be viewed as vital and complimentary tools in the preservation of areas of scenic, cultural, environmental or agricultural value. While PDR often has the advantage of being easier to set up and administer than TDR programs, PDR requires a large amount of public funding and is unlikely to meet the tremendous land preservation goals found in many municipalities. In contrast, TDR programs, once established, use private market forces to redirect development to places where growth is desirable and appropriate. A community's preservation goals are essentially paid for by development and not reliant upon direct voter approval.

• *Agricultural Enterprise Zone* is similar to an Urban Enterprise Zone program, such as exists in Vineland, New Jersey, in that it is a designated area where businesses (farm operators) have the opportunity to voluntarily participate in the program and take advantage of

important economic benefits. These can include benefits similar to those provided by the SADC Term Preservation Program, plus streamlined and expedited water allocation certification, cost-free business plans, management and training services, financial and estate planning, expedited approvals on government loans and costs shares, minimum wage offset grants, broader exemption from sales tax, and other incentives. In turn, the farm owner enters into a term agreement during which time the farm is preserved through an agricultural easement, and the program has right-of-first refusal if the owner chooses to sell the property.

In 2006, a Pilot Agricultural Enterprise District was again proposed for the Gloucester, Salem, and Cumberland County region by the Tri-County Agricultural Retention Partnership (TARP), which is a collaboration of farmers and organizations working in support of agriculture and farm preservation in the area. Such a project requires state approval and allocation of funding similar to the state's Term Preservation Program. It also requires approval by the three counties. To date, Salem and Cumberland counties' Boards of Agricultural and County Agricultural Development Boards have approved the concept, and Gloucester County approvals are being sought. Municipalities could opt into such a program if it is approved at the state and county levels.

Agriculture-Friendly Zoning is a comprehensive land use practice
that coordinates zoning and land use policy in a proactive way to
encourage agribusiness and reduce the incidence of farmer-homeowner
nuisance issues.

The agricultural land use zone identifies active farms, farm product processing and farm support businesses as permitted uses. The zoning regulations would consider the needs of farm operations and permit increased lot coverage, housing for agricultural labor, reduced front setbacks and less restrictive signage regulations. These regulations can significantly reduce the regulatory obstacles, fees, fines, and nuisance complaints faced by many farmers when trying to comply with regulations designed for residential development, not farms.

Alloway Township has undertaken the following studies and reports to aide in balancing the pressures of development and preserving and protecting its farmland and natural resources:

- Environmental Inventory (July 2004)
- <u>Preliminary Investigation for Redevelopment Zone</u> (December 13, 2006)
- Open Space Inventory (January 2006)
- Master Plan Re-Examination (December 2016)
- <u>Feasibility Study for Inter-Municipal Transfer of Development Rights Program</u>
 <u>Alloway, Quinton and Elsinboro Townships</u> (February 2007)

3-6 Development Pressure

Sprawl and development convert farmland in New Jersey to non-agricultural uses at an average rate of 10,000 acres per year. Although the New Jersey Farm Bureau and others place a high level of importance on the maintenance of agricultural uses and farmland, the real estate value of farmland and related structures was \$7.4 billion in 2002 while the value of crop and livestock production was only \$750 million. This disparity continued into 2007 when the real estate value of farmland and related structures was reported to be \$11.2 billion and the value of crop and livestock production was only \$987 million.

Alloway Township remains attractive to developers for the following reasons:

- Relative affordability of acreage compared to counties in the central and northern sections of New Jersey.
- Tillable tracts of land on prime soils, which decreases development costs.
- The scenic beauty of the Township and its rural character.
- The easy accessibility to Route 40 (east and west), and Route 55 (north and south).
- Attractive school system

The viability of farming in Alloway Township is impacted by many issues including government regulation, development pressures and the economics of the market place.

Development pressure in Alloway Township has been relatively high in comparison to other local municipalities. Within Salem County, Alloway Township authorized the fifth highest number of residential building permits — 133 single family residences — between 2000 and 2006, after Woodstown (144), Pennsville (212), Pilesgrove (249), and Pittsgrove (308). Major subdivisions have not been very large in Alloway Township, but the steady growth of residential units along road frontage and the development of smaller subdivisions in the township are a constant encroachment on farming operations and on the health of the farming industry in the township.

As of September 2009, according to the NJDCA Division of Codes and Standards building permits for three single-family housing units were issued in Alloway Township. For this nine-month period 30 permits were issued in all of Salem County. Considering the average number of permits issued annually between 2000 and 2008, it is obvious that the recession has impacted local and regional housing construction.

Table 3-5

<u>Permits Issued for Single Family Residences</u>

(Jan. 2000 – Sept. 2009)

	2000	2001	2002	2003	2004	2005	2006	2007	2008	2009	TOTAL
Alloway Township	10	13	17	31	18	34	10	18	13	3	167
Salem County	161	180	166	208	289	285	197	143	198	30	1,857

Source: NJDCA, Division of Codes and Standards, "New Jersey Construction Reporter", January 2010.

Residential building permits issued between 1990 and 2009 in Alloway Township indicate a relatively high level of building activity, especially for an area outside of the recognized Smart Growth Corridor. A total of 167 residential building permits were issued during this period. Growth in Alloway Township at this time exhibited characteristics similar to those found in other Salem County communities located within growth- management, rural agricultural areas.

Another indicator of development pressure is the value associated with the purchase of easements for farmland preservation. The easement value is the difference between the developable land value of a parcel and the value of the raw land.

Easements in Alloway Township generally exhibit a steady increase in value between 1996 and 2009. The average per acre easement cost in 1996 was \$1,896. By 2009, this cost had increased to \$7,934 per acre. The extent that this increase in easement values exceeds the cost of raw land are directly related to competition for land and increased development pressure.

Table 3-5

<u>Permits Issued for Single Family Residences</u>

(Jan. 2000 – Sept. 2009)

	2000	2001	2002	2003	2004	2005	2006	2007	2008	2009	TOTAL
Alloway Township	10	13	17	31	18	34	10	18	13	3	167
Salem County	161	180	166	208	289	285	197	143	198	30	1,857

Source: NJDCA, Division of Codes and Standards, "New Jersey Construction Reporter", January 2010.

Table 3-5A

<u>Permits Issued for Single Family Residences</u>

(January 2009 – August 2020)

	2009	2010	2011	2012	2013	2014	2015	2016	2017	2018	2019	2020*	TOTAL
Alloway Township	4	3	5	2	4	1	1	17	12	10	3	1	63
Salem County	44	63	54	58	36	41	22	46	50	79	61	19	573

^{*} Data for 2020 is from January - August.

Source: NJDCA, Division of Codes and Standards, "New Jersey Construction Reporter", November 2020.

Residential building permits issued between 1990 and 2009 in Alloway Township indicate a relatively high level of building activity, especially for an area outside of the recognized Smart Growth Corridor. A total of 167 residential building permits were issued during this period. Growth in Alloway Township at this time exhibited characteristics similar to those found in other Salem County communities located within growth- management, rural agricultural areas.

Residential building permits issued in the Township from 2009 through the first eight months of 2020 indicate a significant decrease in activity. For the period illustrated in Table 3-5, the annual average was 18 permits. The more recent data in Table 3-5A indicates an average of five (5) permits annually in the Township. Coincidentally, the percentage of permits in the Township compared with the County has increased from nine (9) percent to eleven (11) percent in the more recent data.

Another indicator of development pressure is the value associated with the purchase of easements for farmland preservation. The easement value is the difference between the developable land value of a parcel and the value of the raw land. Easements in Alloway Township generally exhibit a steady increase in value between 1996 and 2009. The average per acre easement cost in 1996 was \$1,896. By 2009, this cost had increased to \$7,934 per acre. The average cost for easements purchased over the past five years is \$6,100. The extent that this increase in easement values exceeds the cost of raw land are directly related to competition for land and increased development pressure.

Chapter 4 - Farmland Preservation Program

4-1 State Programs

4-1.1 Farmland Assessment

Perhaps the single most important action taken by the New Jersey Legislature to protect and support agriculture was the enactment of the Farmland Assessment Act. The New Jersey Farmland Assessment Act of 1964 permits farmland and woodland actively devoted to an agricultural or horticultural use to be assessed at its productivity value. The Act does not apply to buildings of any kind, or to the land associated with the farmhouse. Buildings and home sites on farms are assessed like all other non-farm property. When and if the land qualified under the Act changes to a non-agricultural or non-horticultural use, it is subject to a rollback tax. It grants special property tax relief to land which is actively farmed.

To be eligible for farmland assessment, five acres of land must be actively devoted to farming, as defined by the statute. Gross sales from agricultural products must have averaged at least \$1,000 per year during the two-year period immediately preceding the tax year in issue, or there is clear evidence of anticipated yearly gross sales, payments, fees, and imputed income amounting to at least \$1,000 within a reasonable period of time, or such amount as may be established by the State Farmland Evaluation Committee. A different formula is used for woodlands and wetlands. A rollback tax penalty is a disincentive to taking land out of production for speculation.

In 2007 (TY2008), 119,257 acres were under farmland assessment in Salem County. This accounts for 55% of the County's total land area. In Alloway Township 13,305 acres or 63% of total land area was assessed as farmland by the Tax Assessor.

In 2017 (TY2018), the acreage assessed as farmland decreased to 113,421 acres in Salem County, while the farmland-assessed area in Alloway Township increased to 13,678 acres. Alloway Township also ranks tenth in the state among all municipalities for the number of acres devoted to agriculture, and has preserved thirty (30) percent of its agricultural lands.

4-1.2 Permanent Preservation Programs



As of January 26, 2021, the SADC had preserved 239,350 acres on 2,695 farms statewide at a total cost of \$1.8 billion. The average cost per acre over the program's 35-year history has increased to \$7,476 and the state share of the cost was 64%. Table 4-1 provides a detailed statewide summary of the SADC's farmland preservation program.

New Jersey initially funded its farmland preservation program through a series of bond issues, which created fiscal uncertainty. In 1999, New Jersey formed the Garden State Preservation Trust Act and created an \$80 million annual funding stream for 10 years through the use of the state's sales tax and supplemental bonds. In 1983 the New Jersey State Legislature adopted the State

Agriculture Retention and Development Act and created the State Agriculture Development Committee. The State Agriculture Development Committee administers a number of preservation programs to assist individuals, municipalities, counties, and non-profit groups to preserve farmland. These programs, which are each based on competitive ranking criteria, are described in the following section.

In 2009, New Jersey voters approved Public Question #1 – the Green Acres, Water Supply and Floodplain Protection, and Farmland and Historic Preservation Bond Act of 2009. This Act authorizes \$400 million in new funding that will enable New Jersey to continue preserving farmland and historic properties; purchase open space for recreation or conservation; fund park improvements; and purchase as open space properties prone to flooding.

On November 4, 2014, voters approved Public Question #2 amending the New Jersey Constitution to create a permanent, two-phase dedication of a firm percentage of the Corporation Business Tax (CBT) to environmental, conservation and preservation programs. Phase One: Starting on July 1, 2015, 4% of the CBT was dedicated to environmental purposes. This continued from Fiscal Year 2016 through Fiscal Year 2019. Phase Two: Starting on July 1, 2019, 6% of the CBT was dedicated to environmental purposes. This increase took effect for Fiscal Year 2020 and continues in perpetuity. Additional detail regarding this program is provided in Section 5-4.

Purchase of Development Easements -

This most common of farmland preservation techniques entails the purchase from a landowner of the right to develop his or her land for nonagricultural purposes. Once those rights are purchased, the land is deed-restricted by a development easement while the land continues to be privately controlled. The easement value is determined by two independent professional appraisals and is the difference between the fair market development value of the land and the value of the land as farmland. The land continues to be farmed and can be sold to another farmer in the future at whatever market price is then current for preserved farmland in the area. Land must be farm-assessed to be eligible and taxes continue to be paid on this privately held land.

Landowners may sell development easements through the Salem County program, which is administered by the County Agriculture Development Board (CADB), or directly to the State of New Jersey through the State Agriculture Development Committee (SADC). In both cases, the farmland is ranked on a number of criteria and high ranking farms are approved for the purchase of development easements. An offer is then made to the landowner, who can accept or reject it.

Within state and county programs, appraisal rules dictate that the value of an easement and of land generally, is to be based on comparable recent sales of farmland in the area. This puts the preservation programs at a disadvantage in relation to the higher, speculative land offers made by developers. In addition, development easement offers are for only part of the value of the land—the easement value.

It can be difficult to compare the financial, as well as the more intangible, benefits of preservation versus development. The advantage of preserving farmland with the easement purchase method is that a landowner gets to continue living on his/her land and can sell it or leave it to heirs, knowing that it will remain open and in farming. The sale of development easements nearly always reduces estate taxes as well. None of this is true with a sale to a developer. A disadvantage of most developer land offers is that there tend to be "contingencies" attached to them — conditions that must be met, such as Planning Board approvals for a proposed development, before the offer will be finalized. This can significantly delay a final sale.

The advantage that a developer has is that an offer for land can be above market value due to the speculative nature of development. The developer can offer more than land is currently selling for because the cost can be folded into each future residential housing unit and because the increased amount will not actually be paid

out for a few years. All of Alloway Township's farmland preservation has been funded through the purchase of development easements using a combination of county and state money.

Planning Incentive Grants -

The State Agriculture Development Committee (SADC) has established a farmland preservation Planning Incentive Grant (PIG) program to provide grants to eligible counties and municipalities as a means of supplementing current farmland preservation programs. This funding, referred to as the PIG program (NJAC 2:76-17A), has as its goal the protection of large areas of contiguous farmland on good soils to enhance the long-term viability of the farming industry in a given area. A municipality can receive up to \$1.5 million per year through this funding source, although new SADC rules require that a given year's appropriation must be spent within three years or the funding will be withdrawn. For each funding cycle, the SADC will establish a base grant allocation to individual, eligible counties and municipalities along with a maximum eligibility for a competitive grant (first come, first served).

The SADC must approve each plan and the annual planning application for a county or municipality to be eligible for funding. Annual PIG application updates must be accompanied by a resolution of support from the governing body, along with documentation that the AAC also reviewed it. Municipal Agricultural Advisory Committee (AAC) must meet at least two times a year and provide documentation of such in its annual Planning Incentive Grant (PIG) application update. This meeting requirement attempts to ensure that the AAC remains engaged in the planning, individual farm application, and funding process.

The rules also include a provision that nonprofit organizations can obtain Planning Incentive Grants for farmland preservation, with the funding to be utilized within two years. A municipality must generate some matching funds, although it can do so in partnership with the County Agriculture Development Board and through county funding.

In order to be eligible for PIG funding, a municipality must:

- adopt a farmland preservation plan element into its municipal Master Plan
 - o comprehensive farmland preservation plans shall be reviewed and readopted at least once every 10 years
- appoint an Agricultural Advisory Committee (AAC)
 - o AAC must meet at least two times a year

- delineate one or more planning areas where farms are "targeted" for preservation if the owners are interested
- adopt a Right to Farm ordinance, and
- establish a dedicated funding source.

In addition, the AAC is expected to consider measures that the township could take that would promote the farm industry and remove barriers to farming. PIG funding allows a municipality to obtain its own state funding and promote preservation and farming within the community directly, as an addition to the state and county efforts.

Targeted farms within the planning area are "preapproved" and do not undergo the ranking and competition for preservation dollars that are part of the direct state and county easement purchase program. The municipality can select the licensed appraisers it wishes to use and can work more directly with farm landowners through its AAC. This tends to strengthen interest in preservation by landowners in the community. PIG funding does impose a financial obligation on the municipality, since the state funds must be matched at a ratio of about 60 percent state to 40 percent municipal and/or county, depending on land values. This formula, which applies to all easement purchase programs, utilizes a sliding scale where the state provides a greater percentage on higher per-acre easement values. The percentage of SADC cost share shall be based upon the following chart.

SADC Cost Share Formula (NJAC 2:76-6.11).

Landowner's Asking Price	Percent Committee Cost Share
From \$ 0.00 to \$ 1,000	80% above \$ 0.00
From > \$ 1,000 to \$ 3,000	\$ 800 + 70% above \$ 1,000
From > \$ 3,000 to \$ 5,000	\$ 2,200 + 60% above \$ 3,000
From > \$ 5,000 to \$ 9,000	\$ 3,400 + 50% above \$ 5,000
From > \$ 9,000 to \$ 50,000	60%
From > \$ 50,000 to \$ 75,000	\$ 30,000 + 55% above \$ 50,000
From > \$ 75,000 to \$ 85,000	\$ 43,750 + 50% above \$ 75,000
From > \$ 85,000 to \$ 95,000	\$ 48,750 + 40% above \$ 85,000
From > \$ 95,000 to \$ 105,000	\$ 52,750 + 30% above \$ 95,000
From > \$ 105,000 to \$ 115,000	\$ 55,750 + 20% above \$ 105,000
From > \$ 115,000	\$ 57,750 + 10% above \$ 115,000

A town needs a dedicated source of preservation funding to meet this requirement so that it can consider bonding for its share of the match and use the dedicated funds for bond financing. However, the PIG funding is like a line of credit from the state: only when a municipal commitment is made for an easement purchase does the funding come into use. It is at that point that municipal and county funding is also required. Overall, PIG funding increases farmland preservation in a community, but it does require additional effort and financing, especially at the county level. For Alloway Township, Salem County is in a position to fund at least half of the non-state share of any municipal PIG project, or up to 25 percent of the total cost, through its Open Space and Farmland Preservation Trust Fund.

The County Open Space and Farmland Preservation Trust continues to grow substantially due to increased ratables and expanding assessment value of total county property. Recently promulgated procedural rules for the SADC strongly support the use of PIG funding by both counties and municipalities in the future, along with the use of other techniques that will support maintenance of agricultural lands and industry viability.

Salem County Board of Chosen Freeholders and Planning Board adopted an Open Space and Farmland Preservation Plan, dated December 2006, in early 2007, which was subsequently updated and adopted in August 2008 to conform to new SADC guidelines. This Update to that Plan represents Salem County's initial application to the SADC for Planning Incentive Grant funding. While municipal cost sharing has not been a formal requirement of the County's farmland preservation efforts (mainly through PDR), it has been an accepted practice, understood by both the County and the municipalities since the program began. The cost-share is based on a formula previously developed between the County and each municipality. This practice would continue with a County's PIG.

Fee-Simple Acquisition -

Farmland can be purchased outright through a fee-simple sale. This approach is sometimes used when a landowner wishes to retire but has no heirs to continue farming or does not want to go through the process of severing the development rights and then selling the land to another farmer. Fee-simple acquisition is available to the Salem County program but since it is more expensive than the purchase of development rights, it has not been used due to limited financial resources. The State of New Jersey, through the SADC, does purchase farmland outright, especially in cases where there is a threat from imminent development. After severing the

development rights, the state then resells the land to an interested farmer through an auction.

In a fee simple acquisition, the entire property is purchased for certified market value or at a negotiated price not to exceed the certified value, and the landowner retains no rights. After making such a purchase, the Salem CADB or SADC will deed restrict the property so that it is permanently preserved for agriculture and sell the restricted farm at auction to the highest bidder. This kind of purchase is effective in an emergency situation where a farm might otherwise be lost. Also, fee simple programs make farmland available to new farmers at a reduced cost. However, it is the most expensive preservation method and cannot be used often. The county has not yet used this method.

Installment Purchase -

Development easements may be purchased through an installment purchase agreement that spreads payment over a period of time, typically 20 to 30 years. Payments to the landowner are semiannual, tax-exempt interest payments and the principal is due at the end of the contract term. A landowner may sell the installment purchase agreement at any time and thus recoup the principal. There are considerable tax advantages to the installment purchase for a landowner. In addition, the installment purchase stretches county and other public funding dollars and allows more acquisitions. Where possible, installment purchases of farms, where payments will occur over a five-year, a six-year, or a greater period, should be sought. This would allow the municipality to consider bonding for acquisitions through a capital budget. In addition, some landowners may prefer this method of payment for tax purposes or other reasons.

The Salem CADB supports the use of innovative funding tools to purchase and preserve farmland in the County. This includes the use of installment purchases. In August 2007, the County Freeholders passed a resolution making the use of Installment Purchase Agreements the standard policy when the County acquires or is a partner in acquiring development rights. This does not mean that all partners are required to use IPAs, but when the County is a partner to such agreements, landowners will need to understand and agree to an IPA for the County's portion.

Currently, the County is evaluating contracts for the Financial Advisory Services that will be needed for this specialized area of financial management. The IPA process will be in place for all preservation applications, including municipal PIG applications, in the 2008 funding round. This will affect all County applications funded in 2008 and

beyond. This does not change how municipalities utilize their own funding, but landowners submitting to the municipal PIGs with a County cost share, must understand and agree to County funding being provided as an IPA. This will permit the County to participate in the preservation of a greater number of farms in the near term, while paying for them over time. As development pressure currently exists and is causing easement prices to rise, this also allows the County to preserve farms at a less expensive rate.

It is anticipated that this program will permit the County to participate in the preservation of a greater number of farms in the near term, while paying for them over time. As development pressure currently exists and is causing easement prices to rise, the IPA also allows the County to preserve farms at a less expensive rate. Prior to the dedicated tax, the County used bond issues to fund a cost-share on the purchase of development rights.

Donation and Bargain Sale -

Land, or the development rights to the land, can be donated by a landowner to a public entity or a non-profit organization, either directly or by will. If the landowner donates a portion of the value of the development rights when an easement is sold, this is called a bargain sale. A bargain sale can result in substantial tax savings for the landowner and can stretch County farmland preservation funds. The landowner donation is a reduction in the amount of gain that is subject to the capital gains tax, and the landowner can take a tax deduction for the amount donated against his or her federal and state income taxes. The contribution is tax-deductible and can be used effectively in estate planning. Such a donation will, of course, ensure that the land remains free from development.

Cooperative/Nonprofit Projects -

A cooperative project involves a partnership and/or funding from more than one agency or organization. This kind of project leverages county farmland preservation dollars and makes use of municipal open space trust funds or grants to non-profit organizations. These "hybrid" projects are an opportunity to use traditional open space funds, where appropriate, to help preserve farm properties, especially where those properties are a mixture of cropland and woodland areas.

Some nonprofit land trusts are actively preserving farmland in southern New Jersey, either through fee-simple acquisition or through the purchase of development rights. SADC grants can provide up to 50% of the fee simple or easement value. Funding for

nonprofit preservation has largely been through Green Acres Planning Incentive Grants, but the SADC will also provide PIG funding for delineated planning areas.

The New Jersey Conservation Foundation, for example, has a farmland project area that encompasses Pilesgrove and Mannington townships in Salem County. Discussions by Alloway with groups like the New Jersey Audubon Society and the New Jersey Conservation Foundation could be very beneficial to the township's preservation efforts. Others active in New Jersey include the Trust for Public Land (TPL), and the Natural Lands Trust (NLT). Natural Lands Trust has preserved more than 600 acres of the Burden Hill Preserve in Quinton Township.

Transfer of Development Rights (TDR)-

The transfer of development rights is a growth management tool that transfers development rights from one location, the preservation or sending area, to an identified growth, or receiving, area. Because developers purchase these rights, the private market provides landowner compensation, making the use of public funds unnecessary. Oftentimes, the purchase of development rights from a sending area grants the developer the right to develop at a higher density elsewhere. This provides incentive for developers to use the TDR option, which is usually voluntary. Mandatory TDR involves the allocation of credits in the sending area based on the zoning prior to TDR enactment. Once the ordinance is in place, the sending area is down-zoned to encourage TDR participation and discourage new sending are development.

The Statewide Transfer of Development Rights Act of 2004 has expanded this power to all of New Jersey's municipalities and counties, the only state in the country to do so. Thus far, Purchase of Development Rights (PDR) has comprised the main strategy in farmland preservation in Salem County and in many areas across the State. The limitations of this approach are directly related to public funding. As the State and local jurisdictions are looking at their own budgets with increased scrutiny, funding for open space and farmland is weighed against other public needs such as schools and services. Funding is thus dependent upon strong and continuous taxpayer support. Winning this support at the polls can be a challenge even when general public sentiment is favorable, as Salem County Freeholders experienced when the open space referendum was defeated in November 2006. Whereas both strategies have their strengths and weaknesses,

TDR and PDR should be viewed as vital and complimentary tools in the preservation of areas of scenic, cultural, environmental or agricultural value. While PDR often has

the advantage of being easier to set up and administer than TDR programs, PDR requires a large amount of public funding and is unlikely to meet the tremendous land preservation goals found in many municipalities, including Salem. In contrast, TDR programs, once established, use private market forces to redirect development to places where growth is desirable and appropriate. A community's preservation goals are essentially paid for by development and not reliant upon direct voter approval. In addition, the development rights are maintained on the tax roles through the TDR program instead of being extinguished as occurs with PDR. However, PDR has the advantage of being available to willing landowners when development rights are limited by environmental constraints and allows the State or locality to hand pick the properties to be preserved at a particular point in time and to fill in gaps, geographically, that will make for better farmland areas in the future.

Setting up TDR programs can be highly controversial and politically charged as the designation of sending and receiving areas and the formula for converting development rights from one to the other are vital decisions. In Salem County, several municipalities and groups of municipalities have explored the potential for TDR within their boundaries. In addition, a feasibility study regarding inter-municipal TDR between Alloway, Quinton, and Salem City has also been conducted. In each of the above efforts, there are hurdles to the implementation of TDR that make it less likely to be successful. Successful TDR requires that there be disincentives to developing on-site in sending areas, while receiving areas are desirable places to live that permit densities that are attractive and economically feasible for developers. Many municipalities, especially those in the eastern and southern areas of the county, do not have the opportunities for an appropriate receiving area where higher densities or the infrastructure to support them is available or appropriate. In addition, the County Master Plan proposes to maintain growth along the western, I-295 corridor while protecting the rural character of the central and eastern portions. When less than 12% of the County is located in the Smart Growth Corridor or in designated centers such as Salem City, Woodstown and Elmer, it will be difficult to simply shift development within one municipality, even where it is desirable to do so.

In Salem County, a TDR program will likely be more successful at the County level than at the municipal level. For this reason, the County and its municipalities have begun to explore the possibility of a county-wide TDR program for Salem County. Establishing TDR at the county level will require a tremendous amount of resources and political will, but successfully implementing such a program is the only feasible long-term solution if Salem County is to retain its rural character. The municipalities, with the County in the lead, will need to partner with the State, nonprofits and

foundations interested in the preservation of open space and agriculture in Salem County. Preliminary discussions regarding the various strategies that could be used and potential partners have begun. It is important that any program developed on the County level be direct in its efforts to coordinate a new TDR program with the existing PDR program. This coordination between the two programs should start during the planning phase of any TDR program and develop into an integral part of the administration of both. This critical coordination component would include ongoing cooperation with the municipalities, outreach to landowners, and continued GIS analysis to determine TDR "hot spots" and areas where PDR may be more appropriate. Using the two programs in tandem will be an important factor in ensuring the success of not just one program or the other, but of the overall goal for land preservation in Salem County.

Regional Transfer of Development Rights -

The TDR legislation enacted by the state in 2004 allows for regional TDR programs involving more than one municipality. Such programs would be similar to the Pinelands program, where "growth areas" are equivalent to receiving areas and "Pinelands Development Credits" are the medium of transfer of development rights and the payment for severing those rights within sending areas.

Outside of the Pinelands and Highlands, no group of municipalities has yet developed a regional program, although this would address the difficulties in rural communities that lack infrastructure or that lack sufficient acreage for a receiving area. A regional program would also direct growth to those towns that need to grow and/or redevelop. The principal barriers to regional TDR pertain to the sharing of costs for the growth that would be borne by the receiving municipalities. The New Jersey legislature is considering an impact fee program that would offset these costs. New Jersey law does not permit a transfer of tax revenues between municipalities, which may be needed before such programs can be developed.

Another barrier to Regional TDR may exist in the nature and current status of municipalities that are logical receiving areas. That is, developers may not be attracted to these towns because of their declining infrastructure or services, especially pertaining to schools. Conversely, the increased density benefits, if shared revenues were possible, might offset and actually improve these communities to a degree that would make regional transfer highly attractive.

Elsinboro Township, Alloway and Quinton Townships, received two Smart Growth grants¹¹ to prepare a multi-jurisdictional Transfer of Development Rights Plan. The "Feasibility Study for Inter-Municipal Transfer of Development Rights Program" concluded that the grant's funding and timeline, as well as the situation of the participating communities, precludes the implementation of a full-fledged multi-jurisdictional transfer of development rights that is compliant with NJSA 40:55D-140.4a at this time. Ultimately, the planning process was utilized to raise the awareness of the Townships with regard to the possibilities of implementing Smart Growth measures, including transfer of development rights, in the face of increasing development pressure. The work of the grant demonstrated the difficulties of setting up a TDR program in an area where there is limited or no availability of public sewer and water. The recent installation of sewerage in the Village area in conjunction with the other benefits of TDR may prompt the Township to reassess the feasibility of this planning tool.

The Term Preservation Program -

As of March 2011 there are approximately 273 acres of temporarily preserved land in Alloway Township enrolled in the Term Preservation Program, according to the SADC. Lack of funding is not a deterrent to this program since the state now has more soil and water grant funding than ever before with the dedicated CBT funds.

There are two farmland preservation programs; the SADC Term Preservation Program and the Municipally-Approved Farmland Preservation Program. In entering either of these programs a farmer signs a contract that restricts the use of the land to agriculture and, in return, may be eligible to receive up to 50% cost sharing for soil and water conservation projects based on the total acres restricted. With the Municipally-Approved Farmland Preservation Program, the municipality participates in the agreement. There are other benefits, in addition to the cost sharing benefits, which include protection against emergency energy or water restrictions, and eminent domain.

For entrance into these programs and to qualify for the benefits, a farm must be in an ADA. Once enrolled, the farm is restricted to agricultural use for a period of eight or 16 years and can be viewed as a trial period for farmers not yet ready to commit to permanent preservation. Technical assistance for the soil and water practices comes through the Natural Resource Conservation Service. As of 2022, there are no Term

¹¹ New Jersey Department of Community Affairs Office of Smart Growth (Grants #03-7091-00 and #04-0241-01)

preservation program farms in Salem Count, however there is one in application in Alloway (Ash Lane Farm - Hitchner).

4-1.3 Salem County Preserved Farmlands

As of January 26, 2021, the SADC had permanently preserved 2,695 farms totaling 239,350 acres statewide. The total preservation cost was \$1,789,272,779 with a per acre average of \$7,476. On average, the state provided 64 per cent of the funding. Salem County was No. 1 in acreage preserved through the state program with 40,509 acres on 367 farms. The total cost to preserve the Salem County acreage was \$176.4 million, and an average of \$4,354 per acre. The state cost share percent was 76.3%; the County/Municipal/Federal cost share was \$41.8 million. Hunterdon County was No. 2, in the state program with 34,460 preserved acres at an average per acre cost of \$8,438 per acre.

4-2 Salem County Farmland Preservation Programs

The County Agriculture Development Board (CADB), which began participating in the state's preservation program in 1989, has preserved approximately 20,000 acres of farmland and critical open space. As of January 26, 2021, 40,509 acres of farmland had been preserved in the County. Salem County has consistently ranked as one of the top three counties in acreage preserved through the state program. The CADB has partnered with the SADC, Green Acres, non-profit groups, municipalities, and accepted land-owner donations in order to further the farmland preservation program in Salem County.

To preserve farmland in Salem County, the Board of Chosen Freeholders created the Salem County Agriculture Development Board in 1990, the same year the county began their farmland preservation program. Farmland preservation efforts began in December 1990 when the Freeholders approved a one million bond issuance for farmland preservation. These funds were used to provide the match required by the state's easement purchase program. In the same year, the Agricultural Lands Preservation Program to be financed through the Salem County Improvement Authority was created. This program was to fund up to \$500,000 in farmland easement purchases annually.

Table 4-1 Summary of Preserved Farmland

Participating County	Number of Farms	Number of Munici- palities	Acres	Average Farm Size	Total Cost	Per Acre Total Cost	State Cost	State Cost Share Percent	County Municipality Federal Cost Share
Atlantic	48	8	5,105	106	17,577,982	3,443	13,423,506	76.37%	4,154,476
Bergen	8	5	335	42	19,752,944	58,927	10,866,840	55.01%	8,886,103
Burlington	235	21	28,943	123	158,798,787	5,487	95,939,649	60.42%	62,859,139
Camden	14	3	1,011	72	13,732,709	13,579	6,149,953	44.78%	7,582,756
Cape May	50	6	2,785	56	18,153,977	6,518	11,062,041	60.93%	7,091,936
Cumberland	222	11	21,154	95	62,585,028	2,959	45,324,693	72.42%	17,260,335
Gloucester	218	14	15,873	73	123,500,938	7,781	78,996,842	63.96%	44,504,096
Hunterdon	443	17	34,460	78	290,774,006	8,438	202,525,120	69.65%	88,248,886
Mercer	114	.8	8,331	73	101,698,823	12,208	59,879,053	58.88%	41,819,769
Middlesex	54	7	4,845	90	61,608,465	12,715	40,400,036	65.58%	21,208,429
Monmouth	210	11	15,513	74	240,786,875	15,522	149,370,989	62.03%	91,415,885
Morris	115	12	7,323	64	148,894,498	20,331	82,943,523	55 71%	65,950,975
Ocean	48	5	3,249	68	26,641,541	8,200	18,104,071	67.95%	8,537,470
Passaic	2	2	56	28	3,553,345	63,399	1,539,426	43.32%	2,013,919
Salem	367	12	40,509	110	176,395,259	4,354	134,582,812	76.30%	41,812,446
Somerset	108	7	8,071	75	138,478,860	17,157	79,846,537	57.66%	58,632,323
Sussex	152	14	16,169	106	54,819,360	3,390	37,233,169	67.92%	17,586,192
Warren	287	19	25,617	89	131,519,384	5,134	84,188,472	64.01%	47,330,912
All Counties	2,695	182	239,350	89	1,789,272,779	7,476	1,152,376,732	64,40%	636,896,047

Source: State Agricultural Development Committee 1/26/21.

Table 4-2
Salem County Agricultural Lands Preserved by Municipality

Municipality	Farms	Acreage	
Alloway	47	5,179	
Carneys Point	5	536	
Elmer	2	419	
Elsinboro	19	1,762	
Lower Alloways Creek	18	2,188	
Mannington	63	8,167	
Oldmans	2	487	
Pilesgrove	63	7,379	
Pittsgrove	52	4,914	
Quinton	26	3,663	
Salem City	1	281	
Upper Pittsgrove	124	14,548	
Totals:	357	49,523	Total Cost \$210,000,66

Source: NJSADC July 31, 2020

The Salem County Board of Freeholders and Planning Board adopted an Open Space and Farmland Preservation Plan in 2007. An update to this document in August 2008 represents Salem County's initial application to the SADC for Planning Incentive Grant funding. The cost sharing formula established between the County and individual municipalities continues under the County's PIG.

4-2.1 Salem County ADA

The Salem County Agriculture Development Board developed the Salem County Agricultural Development Area (ADA) based on statutory and county criterion. The ADA is a designation citing land that has potential for long-term agricultural viability. To be eligible for preservation farms must be located within the ADA. All of Alloway's farmland preservation has been funded through the purchase of development easements using a combination of county and state money. The statutory ADA Eligibility and Ranking Criteria are noted below.

The Salem County Agricultural Development Area was updated in 2004 and in 2008 and now includes nearly two-thirds of the County. Alloway anticipates it will be a key focus of Salem County preservation efforts due to its development pressure and

aggressive preservation efforts to protect lands on prime soils. The County's ADA and Project Areas are generally consistent with Alloway's zoning in terms of agricultural use and farmland preservation.

The criteria for land eligibility and exceptions to these criteria are listed below. The SADC and County ranking criteria are included in the Appendix.

Statutory Criteria:

- 1. The land must be agriculturally productive or have future production potential. Also, zoning for the land must permit agriculture or permit it as a nonconforming use.
- 2. Suburban and/or commercial development must be reasonably non-existent in the proposed ADA area.
- 3. The land must comprise no greater than 90% "of the agricultural land mass of the County."
- 4. Any attributes deemed appropriate by the Board must also be incorporated.

County Criteria:

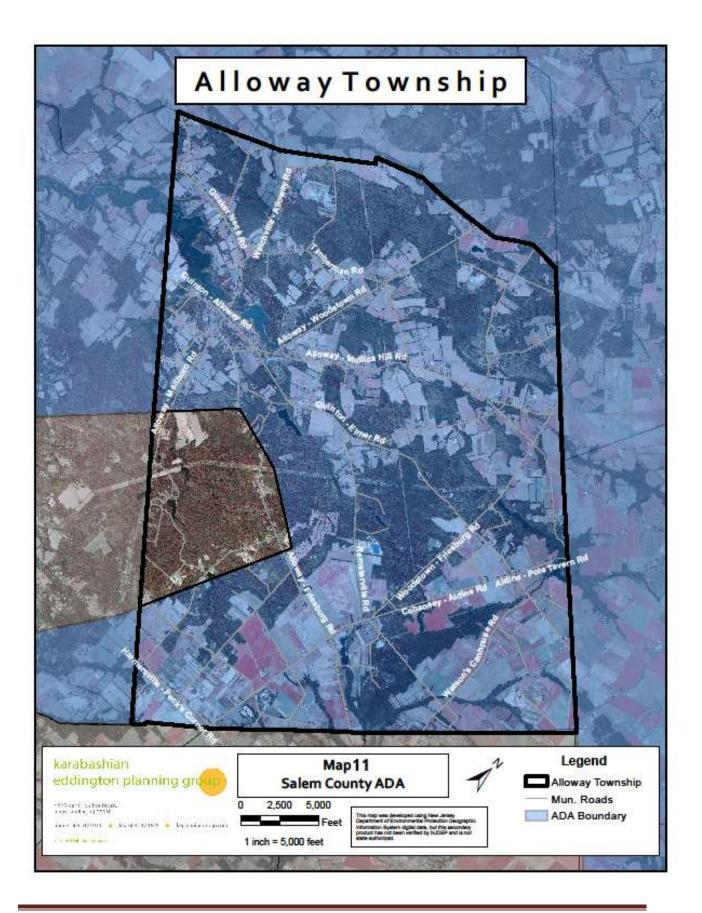
- 1. The ADA must consist of a minimum 500 acres of contiguous land that is farmland assessed. (Contiguous means the properties must share at least a portion of a property line. However, public and utility rights-of-way should not be considered. For example, if two properties are separated by a public road, they are still considered contiguous.)
- 2. Soils within the ADA should be of class I and II as designated by the U.S. Department of Agriculture (U.S.D.A.) Soils Classification System.
- 3. ADA land should not be closer than 500 feet to existing accessible public sewer lines.
- 4. Borough, Town or City land shall not be eligible for inclusion, with the exception of Woodstown and Elmer Boroughs.
- 5. If land has been given final approval by a planning board for non-agricultural use, it may not be included in the ADA.

Exceptions:

- 1. If there is a significant cluster of commercial farms that have been excluded from the ADA, some criteria that excluded these lands may be waived so that the land may be included within the ADA.
- 2. If the soil of a land is exceptionally agriculturally productive and that land has been excluded from the ADA based on other criteria, some of these criteria may be waived so that the land may be included.

3. If a landowner or landowners meet the eligibility to form an agricultural district but were excluded from the ADA, these owners may request reconsideration for inclusion.

The SADC minimum eligibility criteria for participation in the municipal PIG program are discussed in Section 5-2 of this Plan.



4-2.2 Alloway Preserved Lands

Preservation efforts have been underway in Alloway Township for more than a decade. Approximately 20 percent of its farmland is permanently preserved, or approximately 13 percent of all township land, according to the Alloway September 14, 2006 Open Space Inventory (Map 15). Another 7 percent of sensitive township land is permanently restricted through state acquisition. The Township has worked jointly with the State Agriculture Development Committee, New Jersey Green Acres, the New Jersey Conservation Foundation, South Jersey Land Trust, New Jersey Audubon Society, Nature Conservancy, Natural Lands Trust, and the County Agriculture Development Board to preserve farmland and critical open space.

As of November 16, 2020, the New Jersey Conservation Foundation had partnered with Alloway Township and other agencies to preserve over 500 acres of farmland as identified in the following chart.

Name	Block/ Lot	Year Closed	Programs	Alloway Twp. Acres	Easement Holder
Cianfrani	5/23; 6/3 & 18/10	2009	FRPP / SADC Nonprofit Grant	60.6	NJCF
Dougan *	19/25	2102	SADC State-Direct EP. NJCF unfunded assist	61.3	SADC
Matthews 1	33/2.01	2014	FRPP / SADC Nonprofit Grant	30.8	NJCF
McAlonan 1	30/17	2014	FRPP / SADC Nonprofit Grant	31.0	NJCF
Chard	11/32	2016	FRPP / Municipal PIG	24.0	Salem County
Doak *	12/3 & 4	2016	FRPP / SADC Nonprofit Grant	65.0	NJCF
Ray	28/1.05	2016	FRPP / Municipal PIG	63.4	Salem County
Strang, D. & T. *	44/5	2017	SADC State-Direct EP. NJCF unfunded assist	42.3	SADC
McAlonan 2	6/3.01 & 3.02	2018	FRPP / Municipal PIG	13.2	Salem County
McAlonan 3	18/10.01	2018	FRPP / Municipal PIG	28.5	Salem County
Robbins-Williams	12/2	2018	FRPP / Municipal PIG	49.0	Salem County
Sickler	36/4	2019	ACEP / Municipal PIG	30.9	Salem County
Gentile	37 13 & 14	2019	ACEP / Municipal PIG	44.2	Salem County
TOTAL ACRES				544.2	

The New Jersey Conservation Foundation's pending funding farmland preservation projects are identified below.

Name	Block/ Lot	Programs	Alloway Twp. Acres	Easement Holder
Parave	99/10, 10.01 & 14; 101/24	ACEP / SADC Nonprofit Grant	59.4	NJCF
Bell	3/34	ACEP / Municipal PIG	22.7	Salem County
Rieck	64/6	ACEP / Municipal PIG	53	Salem County
TOTAL ACRES		101	135.1	

By July 2009, Alloway Township reached the 2,858-acre mark of preserved farmland, primarily funded through the state program. As of February 2, 2010 a total of 3,014 acres was preserved. The Township's initial Planning Incentive Grant application for the 2009 Funding Round was submitted to the SADC on December 14, 2007. As of September 2, 2021, total preserved farmland in Alloway Township is 5,179 acres at a total cost of \$18M. See Table 4-3 for additional detail regarding these preserved farms. This September 2021 total represents 39 percent of the Township's farmland.

Table 4-3
Preserved Alloway Farms

<u>Owner</u>	Fiscal Year	Program	Acres	Total Cost	Per Acre Cost	Percent SADC Cost
	2006	G A D G ED	104 601	#40 < 122 20	Ф2 200 00	100
Barbara, Edward & Linda	2006	SADC EP	184.601	\$406,122.20	\$2,200.00	100
Bill McAlonan	2014	SADC EP	173.599	\$789,861.80	\$4,549.92	100
COLEMAN, WILLIAM & MARION	2001	Cnty EP	103.708	\$175,451.94	\$1,691.79	75.91
Chard, Daniel V. & Laura R.	2016	Muni PIG	24.067	\$168,469.00	\$7,000.00	50
Coleman, Courtland	1998	Cnty EP	103.919	\$214,904.49	\$2,068.00	74.84
Coleman, Glendon & Elizabeth, & Brenda Kelley	2001	SADC EP	40.299	\$81,242.78	\$2,016.00	100
Coleman, William & Timothy #2	2007	Cnty EP	49.9	\$399,200.00	\$8,000.00	61.25
Coleman, William & Timothy #3	2007	Cnty EP	143.9	\$947,760.00	\$6,586.24	63.64
Conni Lape, Christine Rollo, Joseph Casper, Jr.	2016	SADC EP	96.981	\$513,999.30	\$5,300.00	100
David K. & Tracy L. Strang	2017	SADC EP	159.168	\$811,705.80	\$5,099.68	100
Davis, David	2006	Cnty EP	77.697	\$294,438.30	\$3,789.57	70.26
Doak, Joseph and Cindy	2005	SADC EP	208.521	\$417,042.00	\$2,000.00	100
Dolbow, William #2	2006	Cnty EP	49.827	\$109,668.69	\$2,200.99	71.78
Dougan, Robert & Kathleen	2012	SADC EP	217.5	\$1,182,510.00	\$5,436.83	100
E. JOYCE & SON	1997	Cnty EP	83.154	\$174,605.70	\$2,099.79	78.83
ENGLISH, M.	1999	Cnty EP	333.69	\$527,617.80	\$1,581.16	76.17
Elwell, Clementine	2013	Cnty PIG	69.7	\$460,013.40	\$6,599.91	63.64
Gentile, Benjamin L. Sr. & Charlotte	2019	Muni PIG	44.163	\$247,312.80	\$5,600.00	46.1
HALUSKA, JOHN & WILLIAM	2000	Cnty EP	299.31	\$403,123.50	\$1,346.84	77.41
Heil, Elizabeth & Richard	2008	SADC Fee	143.116	\$301,216.40	\$2,104.70	100
James R. Yanus	2013	Muni PIG	81.047	\$461,523.30	\$5,694.51	65.79
Leslie, Walter T. and Fay S.	2005	SADC EP	123.8	\$246,400.00	\$1,990.31	89.44
Marich, Joseph	2004	SADC EP	75.42	\$150,840.00	\$2,000.00	100
McAlonan, Raymond A. & Regina M. (Lot 10.01))	2018	Muni PIG	28.546	\$185,549.00	\$6,500.00	45.25
McAlonan, Raymond A. & Regina M. (Lot 3.01)	2018	Muni PIG	13.241	\$91,952.00	\$6,944.49	44.82
Mehaffey, Addison & Gilmer Sr. & Gilmer Jr.	2001	SADC EP	123.8	\$228,594.00	\$1,846.48	100
Melchert, Richard H.	2019	SADC EP	163.184	\$959,540.60	\$5,880.11	100
NJCF\Cianfrani	2010	NP EP	60.6	\$484,000.00	\$7,986.80	51.25
NJCF\Doak, Joseph & Cindy	2016	NP EP	68.752	\$395,970.84	\$5,759.41	49.25
NJCF\Matthews, J & M	2015	NP EP	30.784	\$192,012.50	\$6,237.41	49.6
NJCF\McAlonan & Matthews	2015	NP EP	30.784	\$188,910.90	\$6,099.80	48.36
·						
PRICKETT, D. & I.	1997	Cnty EP	167.677	\$247,658.93	\$1,477.00	79.28
Parave., Jr., James C. & Parave, Elicia Marie Smith		NP EP	59.388	\$455,703.40	\$7,673.32	47.89
Peterson, Milton Arthur	2012	SADC EP	142.8	\$698,418.60	\$4,890.89	100
Prestige World Wide Investments, LLC	2015	Cnty PIG	51.353	\$364,352.12	\$7,095.05	62.68
R. H. Vassallo, Inc.	2006	Cnty EP	99.286	\$614,519.20	\$6,189.38	64.52
Ray, W. Henry & Christine L.	2002	SADC EP	181.184	\$206,351.40	\$1,138.91	100
Ray, William Henry	2017	Muni PIG	63.435	\$386,172.70	\$6,087.69	50.72
Robbins, Joseph H. & Williams, Chloe L.	2018	Muni PIG	48.955	\$244,775.00	\$5,000.00	47.01
SIMKINS, O. & P.	1997	Cnty EP	202.572	\$341,402.71	\$1,685.34	79.07
STRANG	2000	SADC Fee	275.8	\$284,000.00	\$1,029.73	100
Sickler Brothers Estate	2012	Cnty PIG	140.699	\$1,055,242.50	\$7,500.00	62
Sickler, Kurt & Donna	2019	Muni PIG	30.872	\$206,662.27	\$6,694.17	46.31
Sickler, Kurt & Donna (Passin Time Farm)	2014	Muni PIG	11.492	\$75,847.20	\$6,600.00	63.64
Simkins, Oscar A. & Peggy B.	2002	Cnty EP	100.02	\$174,634.92	\$1,746.00	75.73
Sloat, Robert	2006	SADC EP	91.833	\$274,851.00	\$2,992.94	100
Turner, Robert L.	2002	Cnty EP	102.16	\$183,222.00	\$1,793.48	75.56
Walter, John H.	2021	SADC EP	<u>2.544</u>	<u>\$14,500.00</u>	\$5,700.00	61.4
TOTALS:			5,179.03	\$18,039,872.99		
Source: NJ SADC, 9-2-21						



4-2.3 Program Coordination

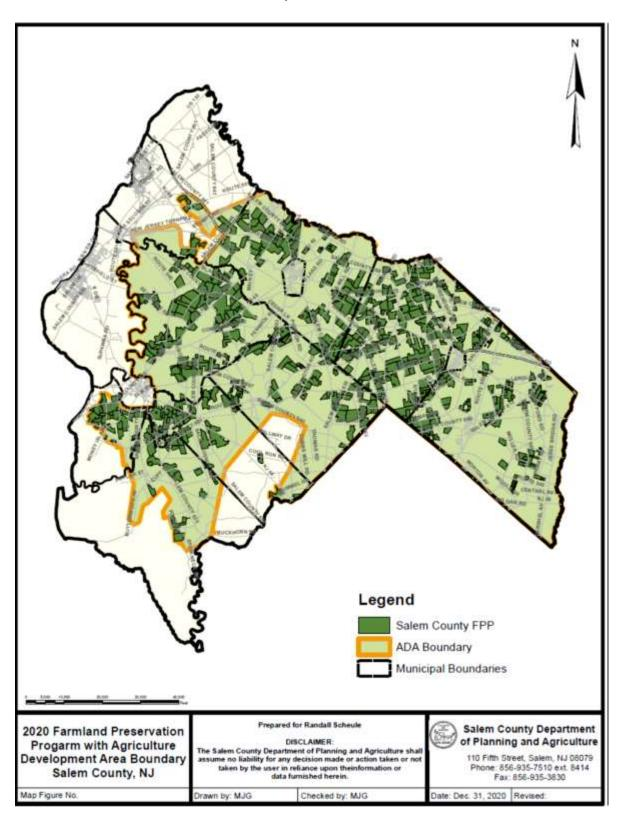
Farmland preservation efforts are most effective when coordinated with other programs and initiatives. To maximize benefits to the community, the Township will endeavor to coordinate all aspects of its land use planning efforts. This will involve Township documents and plans including the Comprehensive Plan (as amended to include this Farmland Preservation Plan), Open Space Inventory, and Environmental Inventory. The Township will also strive to coordinate on-going planning efforts with state, county and regional agencies.

The Township's 2006 Open Space Inventory identifies the status of all parcels 1.5 acres and larger. See Map 16 for the location of these parcels. This Inventory reports the following characteristics for 1,388 total parcels:

•	Public (Township and State owned)	7.39%
•	Farm Qualified (not preserved)	68.29%
•	Preserved Farmland	13.22%
•	Qualified Woodland (not preserved)	4.53%
•	Special Attributes (unique, dedicated)	6.57%

Alloway Township has made a conscious effort to coordinate planning for farmland preservation and open space. The Township's project areas, targeted farms and preserved farmlands as illustrated on Map 16 illustrate the spatial relationship of these important features.

Map 14
Salem County Preserved Farms



All applications for permanent preservation are submitted to the County Agricultural Development Board for ranking and/or submission to the State Agriculture Development Committee. The Township has adopted the ranking criteria of the State and County, ensuring coordination of initiatives.

SADC Strategic Targeting Project -

Through the Strategic Targeting Project (STP), New Jersey has developed a more tactical approach to prioritizing farmland preservation investments, coordinated by the State Agriculture Development Committee (SADC). The STP has three primary goals:

- 1. To coordinate farmland preservation/agricultural retention efforts with proactive planning initiatives;
- 2. To update/create maps used to target preservation efforts; and
- 3. To coordinate farmland preservation efforts with open space, recreation and historic preservation investments.

These goals are realized through protection of large areas of reasonably contiguous farmland that will promote the long-term economic viability of the agriculture industry through the Planning Incentive Grant (PIG) program. The Strategic Targeting Project seeks to target farmland with high-quality soils outside of areas slated for growth by state and local planning efforts. To be eligible for the municipal PIG program, a municipality must establish an Agricultural Advisory Committee, maintain a dedicated source of funding for farmland preservation, establish a farmland preservation plan element, and adopt a right-to-farm ordinance. Alloway has satisfied all four requirements for the municipal PIG program.

The Alloway Township Committee established an Agricultural Advisory Committee (AAC) in 2006 to oversee the development and implementation of a Farmland Preservation Plan and to recommend actions to the Township Committee that will support the agricultural industry. See the inside cover page for a list of AAC members. All meetings of the AAC are open to the public and are published in the newspaper of record for the Township, the *South Jersey Times*.

As discussed below in **Section 5-4 Funding Plan**, Alloway has a dedicated source of funding for farmland preservation, established an agricultural preservation element of its Master Plan and has passed a Right-to-Farm Ordinance.

Salem County's Farmland Preservation Program is consistent with the State's STP goals in that the County's preservation efforts have been coupled with the County's primary planning efforts, including the growth element of the master plan, and the efforts of many of the municipalities on the local level. The County Master Plan has been amended to include a joint Open Space and Farmland Preservation Plan (two volumes in one plan). This innovative approach permitted the County to address the assets and opportunities of each aspect, exploring the shared issues and complimentary strategies as part of one integrated, holistic, and public process. This process was innovative in its ability to highlight the links between open space and farmland as essential elements for smart growth. The county's designated centers continue to support farmland preservation because they understand the link between curbing development on the fringes and their own opportunities for redevelopment and revitalization.

New initiatives developed with this plan update, the implementation of Installment Purchase Agreements (IPAs) which will permit the County to better leverage its limited resources while still meeting the demand for PDR in the short term. For more long-term results, the County has begun to explore the concept of TDR at the County level. Setting up a TDR program is a long-term solution to meeting the County's land use and land preservation goals, but requires significant time, creativity, and resources to set up and administer. In the meantime, the leveraging of the county's PDR capabilities through IPA and seeking out new partners in addition to the municipalities and State, remain the County's most effective tools.

As part of the plan, the County has begun to develop the necessary mapping and databases that underlie and inform its preservation efforts, leading to a more effective and efficient outcome in the long term. Developing this mapping and data, primarily through GIS, allows the County to track its concentrations of preserved areas, evaluate its options, and focus its efforts on the highest quality farmland. With limited funding and resources available, preservation efforts cannot be haphazard; they must be undertaken in a methodical and concerted manner that draws on a variety of resources and supports complimentary initiatives for preservation of open space, environmentally sensitive areas, and historic and cultural resources. The Project Areas discussed later in this Plan demonstrate that the County understands that the preservation of large areas of contiguous, high quality soils is essential if these efforts are to support the industry as well as prevent the land from being developed in a sprawling and inefficient manner.

Salem County will continue to update the mapping and expand its databases in order to track the pattern of land and easement values, preserved areas and applications, assess the gaps and calculate the best target areas for its limited funds. Maps of the Salem County Agricultural Development Area, Project Areas, Soils, and Pending and Preserved Farmland are included in the Mapping and Data Section of this plan. In addition, a listing of Preserved Farms and Target Farms are also located there.

In accordance with the State's Strategic Targeting Project, the Salem CADB has identified three main project areas in the County for farmland preservation. Designation of these areas provides a focus for the Salem CADB to prioritize and promote farmland preservation. The Alloway farms targeted in the County's plan are located in Project Area #1 and Project Area #2. These Project Areas are shown graphically on Map 14. The Township's targeted farms are listed in Table 5-1 and shown graphically on Map 14.

Municipal Initiatives

An inventory and assessment of Salem County's open space and farmland preservation initiatives at the municipal level was undertaken as a part of the Open Space and Farmland Preservation Plan. The summary of these efforts can be found in the Land Use Planning Section of this report. In addition, the CADB intends for regular communications between municipalities and the Farmland Preservation Program to continue and work in concert with each other. Particular attention is paid to the municipal Agricultural Advisory Committees (AACs) for the Townships that have municipal PIG programs.

Salem County has a great wealth of natural resources and thriving ecosystems, and preserving farmland is an essential element of planning that also helps to prevent development from encroaching on the habitat of threatened and endangered species. The *Salem County Open Space and Farmland Preservation Plan*, published in 2006 and updated in 2008, promoted purchasing easements to preserve farmland, adopting conservation design ordinances by municipalities, increasing collaboration to strategically target preservation, creating a coordinated network of agriculture and open space, and cultivating a philosophy of preservation.

Alloway Township completed an *Environmental Inventory* in 2000. This report identifies key natural and cultural resources that exist in the Township. The Environmental Inventory provides the basis for a database that permits the Environmental Commission to systematically and factually support the Township's planning goals with site-specific environmental information.

In 2006, Alloway Township completed and adopted an *Open Space Inventory*, which identified the importance of farmland preservation as an integral component to the retention of open space. The *Open Space Inventory* has provided a partial basis for determining the boundaries of the Project Area in this farmland plan.

The goals of both the *Open Space Plan* and this Farmland Preservation Plan are consistent with each other and with the township's aims of maintaining a strong, active agricultural industry.

The Landscape Project, created by the Endangered and Nongame Species Program of NJDEP's Division of Fish and Wildlife, was also consulted in determining where protective areas are most important and where the focus of preservation should occur. The description of the Project Areas in this Farmland Preservation Plan incorporates information drawn from that source.

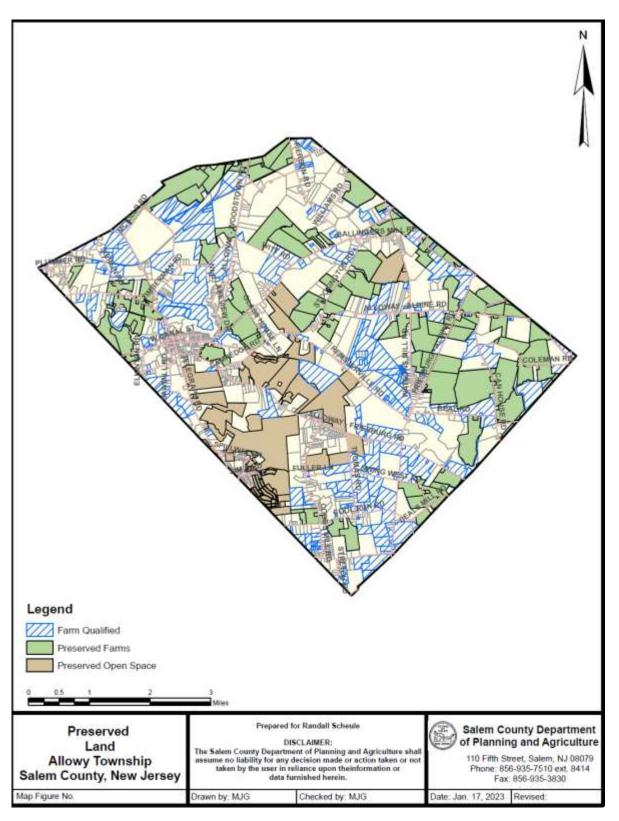
As depicted on Map 15, the majority of the recreational areas are located on the western side of the Township. Most of the farmland existing and proposed for preservation is located in the eastern and northern tiers. There are no trail networks or other open space plans that will present conflicts with the Township's farmland preservation goals.

<u>4-2.5 Monitoring Preserved Land</u>

Alloway Township relies on the Salem CADB to conduct annual monitoring of preserved farmland through its regular monitoring program. Each farm that has been in the Farmland Preservation Program for at least 12 months is inspected to ensure compliance with the requirements of the program. The monitoring program checks to make sure that no new non-agricultural buildings have been constructed without prior approval, that pre-existing non-agricultural uses have not been expanded, and that the site appears to be a functioning as a viable agricultural operation.

Monitoring of preserved farmland is either by the CADB or SADC depending on which agency holds the easement. SADC holds easements on farms acquired through the state direct easement and fee simple programs.

Map 15
Alloway Open Space



Chapter 5 - The Future of Preservation

5-1 Preservation Goals and Objectives

The primary goal of the Township's Farmland Preservation Plan is to retain important farmland and a healthy agricultural industry in Alloway Township by acquiring the development rights on acreage that is most suitable for agricultural production, and on farmland critical to maintaining the integrity of project areas, regardless of size and location.

Alloway Township's goal each year is to maximize participation in available programs by submitting high quality applications. In December 2007, the Township expanded its funding opportunities by submitting an application for a municipal Planning Incentive Grant. In conjunction with the PIG application, the Township also drafted a Farmland Preservation Plan.

Alloway's five-year goal (2010 - 2015), as recommended by the Agricultural Advisory Committee, is to preserve 1,030 acres by 2015. Within the next decade or by 2020, it is the Township's vision to preserve an additional 1,030 acres for a total of 2,060 acres. The 10-year goal is an additional 1,500 acres which will bring the total preserved farmland in the Township to 6,679 acres by 2030.

Alloway's goal is to continue building on existing project areas, to create a preservation buffer to developed areas, and to purchase development rights on acreage that link various project areas and open space areas to each other. The Township places a value on the small, in-fill farm, as well as those farms that provide agricultural viability and critical resource protection.

Alloway Township will continue to participate in the state and county easement program, refer farms for fee simple and direct easement program, and participate in the Planning Incentive Grant program.

From the beginning days of the program – when the County's cost-share was limited to 10 percent and created a gap in full funding – the Township's farmers were encouraged to donate a portion of their easements. The Township also has been successful in encouraging like-kind exchanges and educating landowners about various tax advantages as an incentive to take less than full value.

5-1.1 Project Area

Alloway Township recognizes the importance of all farmland. All land identified for agricultural use within the ADA is eligible for preservation. The Township's main goal is preservation of contiguous blocks of farmland on prime land to enhance the future sustainability of agriculture, which is consistent with the SADC goals.

For purposes of the Planning Incentive Grant, Alloway has expanded its Project Area as illustrated on Map 16 as a means to link and expand existing densities and to encourage landowner interest. The Township's Project Area consists of 19,929.73 acres and specifically excludes the sewer service area and designated growth areas. Alloway Township encourages preservation of all target farms including those listed in the County Plan as a way of leveraging funding from other sources that will enhance farmland preservation efforts locally. Only target farms within the Township's project area will be eligible for Municipal PIG funding.

In 2010, Alloway had preserved 26 farms, comprising approximately 2,858 acres. Three of these farms straddle neighboring township lines. Preserved farms, and state restricted properties are concentrated in significant project areas in the east, north, central, and southwestern sections of the township. As of September 2, 2021, total preserved farmland in Alloway Township is 5,179 acres.

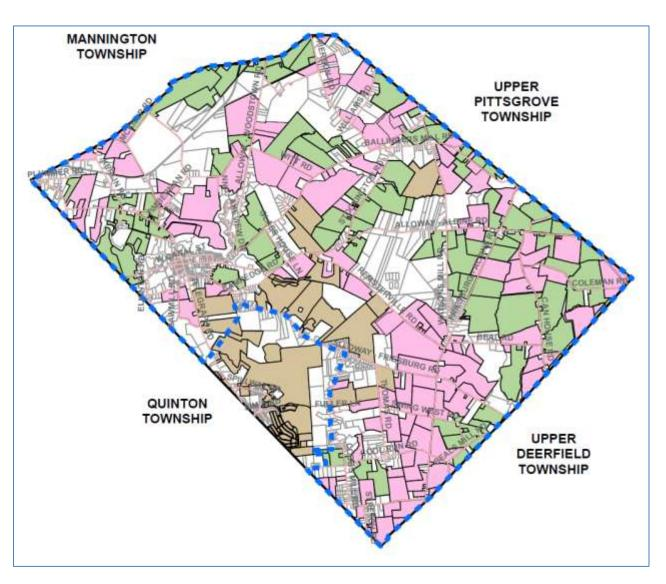
As noted above, the Township employs a strategic approach to farmland preservation that includes cluster zoning and minimum lot size to minimize the impacts of development on agriculture. The Township will encourage efforts consistent with the Strategic Target Project and continue to explore alternatives to easement purchases to preserve farmland.

A target farm is any parcel of farm-assessed land that is 10 acres or greater in size, or any cluster of parcels held by the same owner or related owners in the same vicinity. This updated Plan identifies 148 target farms totaling 5,435.24 acres constituting 27 percent of the total acreage within the Project Area.

The Agricultural Advisory Committee endorses and recommends the farms listed in **Table 5-1** to be targeted for priority preservation. These farms are shown graphically on Map 16.

Farmland in the Project Area has been ranked by the Landscape Project as critical or suitable for grassland-dependent species of rare animals. The Landscape Project, developed by the Endangered and Nongame Species Program of the NJDEP Division of Fish and Wildlife, documents the value of various types of habitats within New Jersey. It then ranks these habitats as to their importance. The highest ranking goes to habitat areas where there has been a documented occurrence of one more species that are on either the federal or the state Threatened and Endangered Species lists, and where there is a sufficient amount of habitat type to sustain these species. Habitat without such documented occurrences, but which are of the type and size that could sustain these species, are ranked as "suitable."

Map 16
Project Area, Target Farms, Preserved Farms & Open Space



Target Farms | Preserved Farms | Preserved Open Space | Project Area Boundary

Table 5-1
<u>Alloway Township - Target Farms</u>

BLOCK	LOT	PROPERTY LOCATION	OWNER NAME	LAND VALUE	ACRES
16	12	WATSONS MILL RD	YOERGER JOSEPH R	14600	37.49
14	3	PIERSON RD	VINCIGUERRA, JOHN + SHERI	7600	11.90
15	11	WILLIAMS RD	SIMON, DAVID	41800	71.59
12	5	PIERSON RD	REBBECCHI, LAWRENCE A JR	11500	19.42
105	8	294 COHANSEY- FRIESBURG RD	MC ALLISTER, LESTER A JR	19600	43.90
64	2	REMSTERVILLE RD	BLANKENSHIP,JOHN W + EICHFELD,DIANA	10700	16.78
114	5.01	STRETCH RD	PARKER, MATT + REBECCA	9200	14.36
8	16	72 TIMBERMAN RD	MARICH, DAVID D & DONNA L	13100	29.60
100	14	THOMAS RD	ASH LANE FARMS, INC	16600	35.80
38	9	FRIESBURG-ALDINE RD	WILSON BROTHERS FARMS	27900	72.91
37	50	WATSONS MILL RD	SCHEESE, DONALD H	600	0.83
102	1	COHANSEY-FRIESBURG RD	SCHEESE, DONALD H	112600	175.90
103	14	FRIESBURG-DEERFIELD RD	SCHEESE, DONALD H	19100	45.32
37	55.01	REMSTERVILLE RD	COLEMAN, ALEXIS & LAURA	1800	2.89
104	2.06	ALLOWAY-FRIESBURG RD	FILBEY, STEPHEN M + ELLEN J	5300	9.84
104	2.04	ALLOWAY-FRIESBURG RD	MC ALLISTER, LESTER A SR & LAURA J	31900	49.79
102	2	ALLOWAY-FRIESBURG RD	SCHEESE, DONALD H	53500	83.58
103	2	COHANSEY-FRIESBURG RD	SLOAT, ROBERT K + ROBERT C	3400	5.36
111	7	COHANSEY-FRIESBURG RD	MEHAFFEY, CARL J JR + MICKELE A	7300	11.42
114	3	PECKS CORNER- COHANSEY RD	MEHAFFEY, CARL J JR + MICHELE A	31900	49.36
13	19	WITT RD	STOLTZFUS, J ELMER + ELIZABETH A	9100	17.30
101	5	THOMAS RD	MEHAFFEY, CARL J JR + MICKELE A	13400	30.43
22	31.07	QUAKER NECK RD	PIERSON, RICHARD E JR	1500	41.68
8	18.01	8 TIMBERMAN RD	SEAGRAVES, DAVID T	400	1.13
103	4	BEAL RD	HITCHNER, GRANT J	1800	9.18
37	46.01	REMSTERVILLE RD	COLEMAN, ALEXIS G JR + LAURA W	39100	61.02
113	3	PECKS CORNER- COHANSEY RD	CHINNICI/COLEMAN, DOROTHY	9100	14.19
111	4	ERNEST GRTN & COHNSY- ALDN	HITCHNER, BARRY L SR + MICHELE D	38700	59.94
30	15	COMMISSIONERS PK	STRAUMANN, SUSAN	3100	7.00
114	13	60 STRETCH RD	PARKER, REBECCA H	40500	1.00
64	7	211 ALLOWAY ALDINE RD	WILLIAMS, RACHEL L + C ROY	36200	56.56
108	3	BEALS MILL RD	GIFFORD BRIAN L	5700	8.89
44	6	60 CANHOUSE RD	COLEMAN, GEORGE A JR	29400	45.92
15	14	PIERSON RD	MORACA, CHRISTINE M	10600	16.52
16	11	COMMISSIONERS PIKE	NIXON, BARBARA	4200	15.93

16	9	COMMISSIONERS PIKE	MORACA, CHRISTINE M	23100	66.95
4	7	PENTON STATION-KERLIN RDS	MYERS, BRENT M + JEAN	10800	22.83
111	11	THOMAS RD	MEHAFFEY, CARL J JR + MICKELE A	13500	21.17
36	8	WATSONS MILL RD	ENGLISH, DONALD A	19200	32.99
36	2	PLEASANT HILL RD	BISHOP, LISA W	4000	9.92
32	1	COMMISSIONER PK&STOCKNGTN	NIXON, BARBARA	1500	3.90
105	3	FRIESBURG-DEERFIELD RD	MC ALLISTER, LAURA JUNE & L A	40800	63.75
13	20.01	WITT RD	STOLTZFUS, J ELMER + ELIZABETH A	3200	5.03
107	1	COHANSEY-FRIESBURG RD	HITCHNER, BARRY L SR + MICHELE D	43600	68.08
103	11	273 CANHOUSE RD	MEHAFFEY, CARL J JR + MICKELE A	33400	52.18
44	11	DARETOWN-BRIDGETON RD	AJ COOMBS INC	40800	61.02
22	36	TIMBERMAN & WOODSTOWN RDS	MALLON, SHARON SAVOY ET AL	39800	97.80
62	4	SAWMILL RD	HAMMOND, PEIRCE A	30800	48.11
103	8	BEAL & WATSONS CANHSE RD	STITES, JON R	10400	16.19
3	36	184 QUAKER NECK RD	KRAMER, JAMES J	19500	80.33
64	10	ALLLOWAY-ALDINE RD	GARTON, GREGORY	5400	16.34
38	6	BEAL & WATSONS CANHSE RDS	BEAL ROAD REALTY LLC	51800	75.63
37	54	REMSTERVILLE RD	SCHEESE, DONALD H	14500	22.70
26	13.01	COMMISSIONERS PIKE	SHIVERS, A-EST %JAMES SHIVERS	31000	77.82
39	20	QUINTON-ELMER RD	SICKLER, ISAAC J + CAROL	20400	31.86
45	1	CANHOUSE RD	COLEMAN, WILLIAM A	36800	51.52
109	3	HARMERSVILLE- COHANSEY RD	RIGGS HOLDINGS, LLC	10100	15.72
104	8	SWING-WEST & COHNSY- ALDN	MC ALLISTER, LESTER A JR	3700	5.82
36	9	WATSONS MILL RD	SOUTHERN N J COUNCIL B S OF AMERICA	29000	54.45
103	2.01	BEAL RD	SLOAT, ROBERT K + ROBERT C	7500	12.90
45	12	OFF TICE LANE	PRESTIGE WORLD WIDE INVESTMENTS LLC	51000	79.97
112	1	COHANSEY-FRIESBURG RD	HITCHNER, BARRY L SR + MICHELE D	7200	11.32
37	46	364 REMSTERVILLE RD	COLEMAN, ALEXIS G JR & LAURA W	50200	1.03
101	14	ERNEST GARTON RD	MCDERMOTT,SHARON + HUBSCHMITT, MARK	13000	26.18
5	1	166 KERLIN RD	MYERS, BRENT M & JEAN D	9600	16.31
5	2	WELCHVILLE RD	SALEM COUNTY IMPROVEMENT AUTHORITY	19200	39.76
45	6	COLEMAN RD	AJ COOMBS INC	14600	19.03
37	46.02	REMSTERVILLE RD	COLEMAN, ALEXIS G JR + LAURA W	700	1.03
8	18	TIMBERMAN RD	SEAGRAVES, DAVID T	10800	22.23
104	6	SWING-WEST RD	MC ALLISTER, LESTER A JR	9800	15.28

100		SWING-WEST & COHNSY-	MO ALLIGHED LEGHED A ID	10500	05.50
106	5	ALDN	MC ALLISTER, LESTER A JR	18700	27.70
111	6	COHANSEY-FRIESBURG RD	HITCHNER, BARRY L SR + MICHELE D	22300	34.92
16	6	264 WILLIAMS RD	REEVES, GEORGE A & KIMBERLY RRP	10700	15.44
63	7	ALLOWAY-FRIESBURG RD	ABBOTT, JOSEPH S JR	10300	30.32
30	17.01	STOCKINGTON RD	HANNAH, THOMAS S + GWENDOLYN J	11900	29.00
42	2	DARETOWN-BRIDGETON RD	AJ COOMBS INC	8600	12.84
38	19.01	4 BEAL RD	ALLONARDO, KATELYNN ET AL	7400	11.60
22	31.06	QUAKER NECK RD	PIERSON, RICHARD E JR	800	10.62
104	3	ALWY-FRSBRG & COHNSY- ALDN	SCHEESE, DONALD H	25700	40.14
103	13	FRIESBURG-DEERFIELD RD	WILSON, NANCY A + SCHEESE, DONALD J	63100	125.87
39	7	FRIESBURG-ALDINE RD	WILSON BROTHERS FARMS	11200	21.63
3	41	146 QUAKER NECK RD	MCKELVEY, LARRY A + BARBARA L	5700	11.76
13	20	WITT & COMMISSIONERS PK	SHIVERS, A-EST %JAMES SHIVERS	28400	46.75
22	31.01	TIMBERMAN RD	GREEN, NANCY RAYNOR	44300	172.87
110	7	162 PECKS CNR COHANSEY RD	NELLING, THOMAS R + QUINA P,CO- TRST	28200	44.05
36	15	574 ALLOWAY ALDINE RD	SICKLER, CAROL A	17900	54.68
44	1	67 ALDINE SHIRLEY RD	COLEMAN, GEORGE A JR	25500	39.87
19	4	QUAKER NECK RD	SEAGRAVES, WILLIAM T,SUZANNE+ DAVID	5200	8.11
109	2.07	COBBS MILL RD	N&K VENTURES, LLC	4100	6.47
114	2	PECKS CORNER- COHANSEY RD	MEHAFFEY JR, CARL J + MICHELE A	16900	24.70
111	3	ERNEST-GARTON RD	HITCHNER, BARRY L & MICHELLE L	16600	26.00
111	12	PECKS CORNER- COHANSEY RD	MEHAFFEY, CARL J JR + MICKELE A	36400	56.86
37	47	WATSONS MILL RD	SCHEESE, DONALD H	35700	62.60
45	2	COLEMAN RD	COLEMAN, ROLAND JAY	25100	43.85
46	1	WATSONS CNHSE & TICE LN	CANHOUSE PROPERTIES LLC	17300	25.77
64	2.01	REMSTERVILLE RD	GLASS, STEVEN J + PRICE, RICHARD G	32300	58.74
38	2	CANHOUSE RD	COLEMAN, GEORGE A JR & LAURA	17900	37.55
45	13	OFF COLEMAN RD	COLEMAN, KRISTEN H	10100	15.75
36	19.01	ALDINE-DARETOWN RD	BOY SCOUTS OF AMERICA,SJ COUNCIL	33700	52.62
109	3.01	PECKS CNR-COHANSEY RD	N&K VENTURES, LLC	11200	17.15
11	28	ALLOWAY-WOODSTOWN RD	RODGERS, STEPHEN J & ROBERTA R	30700	150.34
103	3	BEAL RD	SCHEESE, DONALD H	14500	22.64
13	10.01	282 ALLOWAY- WOODSTOWN RD	CLANTON, KEVIN + REBECCA	7300	14.40
112	2	COHANSEY-FRIESBURG RD	GIFFORD BRIAN L	39300	61.44
19	8	QUAKER NECK RD	STUBBS, JAMES + LAUREN	13000	29.64

63	7.06	ALLOWAY-FRIESBURG RD	ABBOTT, JOSEPH S JR	4000	6.20
104	4	THOMAS RD & MOORE'S LN	MCALLISTER, LESTER A JR	1600	43.76
36	6	BALLINGERS MILL RD	BOY SCOUTS OF AMERICA SO NJ	20100	56.12
34	6	PLEASANT HILL RD	CNCL BISHOP, LISA W	13600	21.18
43	1	POLE TAVERN-BRIDGETON RD	AJ COOMBS INC	1400	1.84
114	6	LAWRENCE RD	VAN METER, ALFRED C, ETALS	29500	54.91
104	7	COHANSEY-FRIESBURG RD	MC ALLISTER, LESTER A JR	45300	78.55
19	5	QUAKER NECK RD	SEAGRAVES, WILLIAM T + SUZANNE S	14900	27.03
64	2.05	REMSTERVILLE RD	BLANKENSHIP,JOHN W + EICHFELD,DIANA	600	0.92
30	16	COMMISSIONER PIKE	VASSALLO LAND & CATTLE, LLC	84800	189.39
5	8	WELCHVILLE RD	SALEM COUNTY IMPROVEMENT AUTHORITY	29700	67.18
7	2	WELCHVILLE RD	SALEM COUNTY IMPROVEMENT AUTHORITY	12300	27.43
103	10	CANHOUSE RD	STITES, JON R	16500	33.34
3	36.02	184 QUAKER NECK RD	KRAMER, JAMES J SR & DOLORES T	3800	6.00
37	17	REMSTERVILLE RD	MABEY, WARREN JR + KRYSTAL LYNN	19900	49.42
22	31.02	N GREENWICH ST	PIERSON, RICHARD E JR	62300	97.39
11	16.01	296 TIMBERMAN RD	GOSS, JAMES B JR	7600	11.88
15	5.02	PIERSON RD	VERNA, FRANK	6500	11.71
105	1	ALWY-FRSBRG & COHNSY- ALDN	SCHEESE, DONALD H	24600	38.51
100	10	COBBS MILL RD	GANT, CATHLEEN + MICHAEL D	3200	15.00
16	10	COMMISSIONERS PIKE	NIXON, BARBARA	19500	39.86
30	15.02	197 COMMISSIONERS PK	STRAUMANN, SUSAN	3200	7.20
38	3	125 CANHOUSE RD	COLEMAN, WILLIAM A	16500	24.38
13	10	26 WITT RD	H & I HARRIS COMPANY LLC C/OHEANEY	17500	27.37
103	15	FRIESBURG-DEERFIELD RD	MC ALLISTER, LAURA JUNE & L A	3600	25.25
114	7	ROBERTS RD	HOMESTAKE NURSERY LLC%C MCGOLDRICK	10300	14.05
38	2.01	CANHOUSE RD	COLEMAN, GEORGE A JR	2100	10.93
26	12	WITT RD	HORNER, WILLARD KIRK	35400	121.26
30	24	COMMISSIONERS PIKE	ZEMITIS,F,J & R MADDOX & E YOUNG	22600	54.46
62	3	SAWMILL RD	BRADBURY, GEORGE W III + MICHELE H	3900	15.43
61	4	WATERWORKS & SAWMILL RDS	BRADBURY, GEORGE W III + MICHELE H	12100	22.68
3	34	QUAKER NECK RD	BELL, JOSEPH R SR & ROBIN B	11800	22.71
106	7.01	ERNEST GARTON RD	HITCHNER, DAVID E & MARGARET E	14300	27.21
106	4	SWING-WEST RD	HITCHNER, DAVID E & MARGARET P	25700	36.58
106	2.01	THOMAS RD	HITCHNER, DAVID E & MARGARET E	32200	65.33
106	8	COHANSEY-FRIESBURG RD	HITCHNER, DAVID E & MARGARET P	41600	62.50
64	6	297 REMSTERVILLE RD	RIECK, CARL E + DEANNE	26600	52.00

44	4.03	ALDINE-SHIRLEY RD	COLEMAN, ARLENE H-EST	600	1.00
44	4.04	ALDINE-SHIRLEY RD	COLEMAN, ARLENE H-EST	700	1.03
44	4	141 ALDINE-SHIRLEY RD	COLEMAN, ARLENE H-EST	56600	88.43
44	4.02	ALDINE-SHIRLEY RD	COLEMAN, ARLENE H-EST	600	1.00
112	3	COHANSEY-FRIESBURG RD	ALE, KENNETH O + CAROL H	6600	10.25
Total					5,435.24

5-2 Eligibility and Ranking Criteria

The SADC's rules at NJAC 2:76-6.20 set forth minimum eligibility criteria for all farms participating in any farmland preservation program including the Planning Incentive Grant. By reference, the Township has adopted the minimum eligibility criteria of the State Agriculture Development Committee for farmland preservation applications. This eligibility criterion is also used by the County Agriculture Development Board ensuring coordination between the Township, County and the State. The Township does not require the farmland to be farmed by the owner.

The Township has adopted the ranking criteria used by the County Agriculture Development Board to prioritize farms. The Township will use the same criteria for the Planning Incentive Grant — with one exception. The Township will accept and prioritize applications from small farms that would provide critical infill or linkage to densely preserved areas on an individual basis. For example, waivers of minimum lot size can be granted in certain circumstances such as when a farm is surrounded by contiguous preserved farmland.

The SADC criteria for land eligibility are summarized below. A complete version of the Salem CADB Ranking Criteria Spreadsheet and SADC minimum eligibility criteria (NJAC 2:76-6.20) are included in Appendix C and Appendix D, respectively.

For lands less than or equal to ten (10) acres in size:

- the land must produce agricultural or horticultural products of at least \$2,500 annually;
- at least 75 percent of the land or a minimum of five (5) acres, whichever is less must be tillable;
- at least 75 percent of the land, or a minimum of five (5) acres, whichever is less, must consist of soils that are capable of supporting agricultural or horticultural production; and
- the land must exhibit development potential based on certain standards.

For lands greater than ten (10) acres in size:

- at least 50 percent of the land, or a minimum of 25 acres, whichever is less, must be tillable;
- at least 50 percent of the land, or a minimum of 25 acres, whichever is less, must consist of soils that are capable of supporting agricultural or horticultural production; and
- the land must exhibit development potential based on standards set forth in the rule.

In determining the target farms within the Project Area, Alloway Township has used a minimum farm size of ten (10) acres. This size relates development potential to the township's Agricultural Zoning and allows for the targeting of key parcels that satisfy the Township's preservation objectives.

5-3 Ancillary Policies for Preservation Applications

Alloway Township abides by all policies adopted by the County Agriculture Development Board and the State Agriculture Development Committee with respect to housing opportunities allowed on preserved land, replacement of housing, Residual Dwelling Site Opportunities, division of the premises, and severable and non-severable exceptions as outlined below.

5-3.1 Approval of Housing Opportunities

On preserved farms, agricultural labor housing must be approved by the SADC and the CADB, who both recognize the need to house those who work on farms. There are a number of financing opportunities to enable farmers to construct housing for agricultural labor.

Replacement housing on preserved farms must also be approved by the SADC and the CADB. The county has no additional policies on replacement housing beyond the state requirements.

According to SADC Policy P-31, the intent of a Residual Dwelling Site Opportunity (RDSO) is to provide the limited future construction of a residential unit or units for agricultural purposes on presently preserved farms. RDSOs must be assigned to farms prior to preservation and are limited to a maximum of density of 1 RDSO

(including existing dwellings) per 100 acres. Each request must first be approved by the CADB and then evaluated by the SADC. The landowner must complete a CADB/SADC application and adequately explain how the construction and use of the residential unit is for agricultural purposes. The residential unit must be occupied by at least one person engaged in farming activities, including production, harvesting, storage, grading, packaging, processing, or sale of crops, plants, or animals. The location of the dwelling unit must be approved by the municipal planning board. There are no restrictions on the relationship of the occupant(s) of the unit and the owner of the premises. Thus, the unit can be used for agricultural labor housing. If approved, the applicant has up to three years from the date of approval to construct the residential unit.

5-3.2. Division of the Premises and Approval of Exceptions

Alloway Township has not developed specific policies pertaining to division of premises and approval of exceptions. For the present, the township will follow county practice regarding these situations and will accord with all state requirements.

As described in SADC Policy P-30-A, a landowner wishing to divide a permanently deed-restricted parcel must receive the joint approval to do so from the CADB and the SADC. Divisions must be for an agricultural purpose and result in parcels that are suitable for a variety of agricultural operations that yield a reasonable economic return under normal conditions solely from the parcel's agricultural output. The SADC's main objective in preserving land is to retain large masses of viable agricultural land; agricultural parcels become less viable if reduced in size. A landowner requesting a division of premises must answer a series of questions relating to the current and proposed lot lines of the parcel, the current and proposed agricultural use of the parcel, and future agricultural viability, such as access and soil quality, of the preserved parcel(s). If a landowner can satisfactorily demonstrate that the new parcels can support viable agricultural operations, the SADC and the CADB may approve the division.

The application for farmland preservation allows for a portion of the property to be excepted from (not included in) the preservation. This exception can be either severable or non-severable. A severable exception can be sold separately from the remainder of the premises and can be subdivided, neither of which is possible with a non-severable exception. If farmland that is being preserved does not have an attached dwelling, it may be advisable to require that a non-sewerable exception be incorporated into the preservation application, in order to allow for a future dwelling

to be built. However, this need varies with the size of the parcel being preserved and other conditions.

The Agricultural Advisory Committee of Alloway Township will examine the merits of such a requirement over the course of the next few months. In the interim, it will be guided by the County Agricultural Development Board's experience with exceptions. The AAC will also review housing opportunities, labor housing and housing replacement policies with respect to agricultural operations with the goal of retaining agriculture while simultaneously minimizing potential land use conflicts. Considering the results of this review the AAC will forward their recommendations to Township Committee for their consideration and possible ordinance revisions.

5-4 Funding Plan

It is generally recognized that productive farmland helps keep municipal taxes down, increase property values, benefits the environment, adds to a community's character, is part of the State's heritage and ensures that New Jersey residents continue to have access to an abundant supply of locally grown fresh food and agricultural products. Numerous studies have documented the benefits of a one-time tax for farmland preservation over the community service costs associated with conventional development.

In general, the amount of funding that a municipality can generate is not sufficient to finance the purchase of significant land for preservation. Municipal funding can, however, provide bond financing that will provide substantial dollars for the preservation effort. A municipal preservation trust can also fund the planning and other direct costs of the municipal preservation program.

Many New Jersey communities have adopted a tax to support an Open Space and Farmland Preservation Trust Fund. This typically begins as a one cent tax per \$100 of assessed property value, but can be as high as nine cents per \$100. These funds usually also support historic preservation. They can be used for direct acquisition or as the municipal match to county and state funding. Trust funds are the source of matching dollars for most active recreation land acquisitions, and their match to county funding for farmland preservation often increases the ranking level of a particular farm. If the tax impacts of expanded school enrollments due to increased development are compared to the preservation tax, the preservation tax will always be substantially less.

A community may choose to fund its Preservation Trust through a means other than a tax. Annual allocations from general funds or direct bonding are two means used by some New Jersey communities. The objective is to have a dedicated source of funding for preservation within the community.

In 2004, 53 percent of the total 1,656 votes cast favored a non-binding referendum to create a stable funding source to acquire open space and farmland, including natural areas, sensitive habitats, and water resources. Alloway voters gave their approval to a dedicated tax not to exceed two cents. A referendum passed by Alloway voters in the 2013 general election provides the Township with approximately \$14,000 annually for farmland preservation. Lands purchased with this money is permanently restricted from development to insure the preservation of present agricultural use and/or maintenance of open space and the rural character of Alloway Township.

In the 2005 budget, \$18,757 – the equivalent of one cent – was placed in the Township budget for preservation. The tax is evaluated annually to determine municipal needs and priorities, and unused balances can be carried forward for future needs. As of December 31, 2020, the Township's Open Space and Farmland Trust Fund carried a balance of \$91,424.88.

Due to the level of funding necessary to preserve farmland, the Township continues to rely primarily on the state's direct easement program. As of January 2021, The SADC has contributed \$3,235,756.03 through the direct easement purchase and fee simple acquisition programs to preserve farmland in Alloway that did not require a cost share, according to SADC summaries.

In an attempt to preserve its agricultural heritage, Salem County initiated a number of innovative funding schemes aimed at permanently preserving farmland and expanding existing agricultural operations. Farmland preservation efforts began in December 1990 when the Salem County Board of Freeholders approved a one-million-dollar bond issuance for farmland preservation. The money went towards paying the 20 percent local match required by the State's easement purchase program for agricultural lands leading to the permanent preservation of 1,762 acres of farmland.

Also in December 1990, the Salem County Board created the Agricultural Lands Preservation Program to be financed through the Salem County Improvement Authority. In November 2002, voters approved two cents per \$100 of assessed value of real property to be dedicated towards farmland preservation. In 2005, the Board of

Chosen Freeholders adopted a resolution for a bond sale to fund the ordinance. Also in 2005, the two cents per \$100 of the assessed value of real property dedicated tax was collected from taxpayers for the first time for farmland and open space preservation projects. As of 2006, this Farmland and Open Space Tax has accrued over \$800,000 annually for preservation, including bond repayment, in the County. The funding helped further invigorate the preservation program and lead to the County's milestone 20,000th acre of preserved farmland in 2006.

On November 4, 2014, voters approved Public Question #2 amending the New Jersey Constitution to create a permanent, two-phase dedication of a firm percentage of the Corporation Business Tax (CBT) to environmental, conservation and preservation programs. Phase One: Starting on July 1, 2015, 4% of the CBT was dedicated to environmental purposes. This continued from Fiscal Year 2016 through Fiscal Year 2019.

Phase Two: Starting on July 1, 2019, 6% of the CBT was dedicated to environmental purposes. Of this 6 % dedication:

- 12% goes to hazardous waste discharge remediation
- 5% goes to removal of underground storage tanks
- 5% goes to water pollution monitoring and prevention
- 78% goes to Garden State Preservation Trust Programs:

Of the sum dedicated to Garden State Preservation Trust Programs:

- 62% goes to Green Aces programs
- 60% to Green Acres State Park and refuge acquisition, recreational development and capital projects
- 30% to Green Acres local acquisition, recreational development and stewardship grants
- 10% to Green Acres nonprofit acquisition, recreational development and stewardship grants
- 31% goes to Farmland Preservation
- 7% goes to New Jersey Historic Trust resource preservation grants

On February 3, 2021, SADC announced that the Governor has signed the Farmland Preservation Program's FY21 Appropriations bills totaling \$57.15M. The SADC has allocated \$6.5M to municipal grant base grants and added \$5M to the competitive grant fund. The municipal competitive grant fund now totals \$10M, of which any single municipality may qualify for up to \$1M.

2006 Referendum

The Board of Chosen Freeholders placed a question on the November 2006 ballot asking voters to approve an increase of two cents for the dedicated tax which funds the land preservation program in Salem County. Specifically, the question on the ballot asked residents if the 2002 approved two cent tax should be increased to four cents. The voters did not support the referendum and the question failed (53.5% no, 46.5% yes). At the November 29th public meeting on the *Open Space and Farmland Preservation Plan*, Freeholder Director Lee Ware confirmed the Freeholders commitment to open space and farmland preservation and pledged continued support for land conservation in Salem County.

The cost of purchasing the development rights in recent years has ranged from \$4,500 to \$15,000 per acre. The average cost of an easement in the County in 2007 was approximately \$8,000 an acre, an increase of nearly 55% over the average cost in 2006 and more than double the average cost per acre in the year 2000. These numbers also depend upon the location within the County, as farmland in the northern portion of the County are under greater pressure of development and therefore have higher values. The housing market has noticeably cooled and these numbers will likely represent a temporary plateau in assessment values. However, these will continue to stretch the government's ability to purchase development rights. Salem County typically pays approximately 20% to 25% of the cost of an easement (with the State paying the remaining share). There exists a variation in farmland value in the County, as the northern tier of the County is becoming significantly higher. As this cost per acre increases, the County may need to pay more per acre based upon the state's sliding scale for cost-share on farmland preservation projects.

There are currently 175 applications comprising 11,382 acres that have been submitted to the program. Of these, 104 applications representing 8,289 acres are located within the County's project areas and are included on the Target Farms list in the Appendix. This represents 31% of the program goals of 26,000 acres over ten years. At the current County average of \$8,000 per acre, purchasing these easements this could cost approximately \$66,310,000 in today's dollars.

Open Space and Farmland Preservation Trust

Though the November 2006 ballot question asking voters to approve an increase of two cents for the dedicated tax for land preservation rejected by County voters, Freeholder Director Lee Ware confirmed the Freeholders commitment to open space and farmland preservation and pledged continued support for land conservation in Salem County. The failure of the 2006 Open Space and Farmland Preservation

referendum to garner voter support only proves that greater outreach and more creative approaches are needed if the County is going to meet its farmland preservation goals. Such strategies must include a countywide TDR program and installment purchases, but the need for increased funding will remain. The Freeholders may revisit the referendum in 2008 or 2009, but only with a more targeted and cooperative effort to "get out the word" on the importance of open space and farmland preservation.

Leveraging County Funding

The CADB also supports the efforts of local municipalities to provide matching funds for farmland preservation, such as is being done in Pilesgrove and Pittsgrove Townships through the use of the municipal PIG program through the SADC. Mannington Township also supports the farmland preservation efforts of their local landowners and contributes 1% of the easement purchase price. Pilesgrove and Pittsgrove have established Planning Incentive Grant (PIG) project areas in their communities and have dedicated matching funds to purchase the targeted farms within these project areas. Pittsgrove is planning to establish a second PIG project area in their community to help leverage their funds with county and state funding to expand their farmland preservation efforts. At least one other municipality is preparing its own PIG program and area(s).

The CADB has taken appropriate steps towards the completion and update of the County's Farmland Preservation Plan as this will represent the County's first step in applying for the County Planning Incentive Grant program and thus another source of leverage, though admittedly a limited one as well.

The Salem CADB also notes that there will be increasing potential for leveraging County dollars by cost sharing with N.J. Green Acres, and other state and federal agencies, as well as nonprofit organizations. (A list of potential grants and funding is included in Appendix). New Jersey Conservation Foundation has received a \$1 million matching grant from the SADC for the preservation of farmland in Salem County through the SADC's nonprofit grant program.

These are opportunities for Salem CADB to expand their preservation program and leverage limited County funds.

5-5 County Cost Share

The Township will request that the County cost-share 50 percent of the actual unfunded amount of a municipal PIG preservation purchase, less 50 percent of any actual dollar value created by a landowner donation or third-party source (non-profit organization, other government agency, private donor, etc.)

For example:

A farm easement purchase price is established at \$10,000 per acre.

Assuming a cost-share of \$6,000 from the SADC, the remaining unfunded portion is \$4,000.

A nonprofit organization agrees to contribute \$1,000 per acre and a corporation offers \$1,000 per acre, reducing the unfunded amount to \$2,000 per acre.

Under the PIG formula, this unfunded balance shall be divided equally between the County and the Township.

The Township welcomes the opportunity to offer an installment purchase plan as an incentive to applications for permanent farmland preservation. As noted in Section 4-2 above, the County Freeholders passed a resolution in August 2007, making the use of Installment Purchase Agreements the standard policy when the County acquires or is a partner in acquiring development rights.

For purposes of this financial plan, it is assumed that the county program will provide \$61,440 annually for the 10-year period for a total county contribution of \$614,400. The following table illustrates the respective Township, County and State cost share for this 10-year PIG grant.

Table 5-2
Cost Sharing

Year	Township	County	State	Acreage Per Year	Total Cost per Year
2010	\$61,440	\$61,440	\$184,320	38.4	\$307,200
2011	\$61,440	\$61,440	\$184,320	38.4	\$307,200
2012	\$61,440	\$61,440	\$184,320	38.4	\$307,200
2013	\$61,440	\$61,440	\$184,320	38.4	\$307,200
2014	\$61,440	\$61,440	\$184,320	38.4	\$307,200
2015	\$61,440	\$61,440	\$184,320	38.4	\$307,200

2016	\$61,440	\$61,440	\$184,320	38.4	\$307,200
2017	\$61,440	\$61,440	\$184,320	38.4	\$307,200
2018	\$61,440	\$61,440	\$184,320	38.4	\$307,200
2019	\$61,440	\$61,440	\$184,320	38.4	\$307,200
Totals	\$614,400	\$614,400	\$1,843,200	384	\$3,072,000

Source: Alloway Township Agricultural Advisory Committee. Based on average of \$8,000 per acre. Assumes Installment Purchase Plan.

Alloway Township will utilize a portion of the funds collected via its Farmland and Open Space tax to finance its portion of the cost share for this program. In the event these tax proceeds are not sufficient, the Township could generate its match through the issuance of a 20-year municipal bond. To finance this bond, the balance in the municipal trust fund, supplemented by subsequent installments and retained interest, would provide a portion of the bond funding.

5-6 Program Resources

The Alloway Township Agricultural Advisory Committee does not have a paid staff. It relies on resources available within the Township and the assistance of a planning consultant. The AAC does not retain its own solicitor, but has access to the Planning Board and Township's legal counsel on a limited basis.

The Agricultural Advisory Committee has relied primarily on the County Agriculture Development Board and the resources of the State Agriculture Development Committee and Green Acres to develop a data base and GIS resources. In addition, the Committee has access to planning reports and related documents prepared for the Township including the municipal Open Space Inventory and Environmental Resource Inventory, and County open space and farmland preservation plans.

5-7 Factors Limiting Preservation Implementation

There is a very high interest in preserving farmland on the part of farmland owners and residents. The continued success of Alloway's farmland preservation program is largely dependent on factors outside of the Township's control, such as landowner interest, cost per acre, and the availability of long-term state funding. To encourage landowner interest, this Plan Update enlarges the Project Area and significantly increases the number of target farms.

Although the availability of long-term state funding for farmland preservation was a concern for Alloway's farmland preservation efforts, in 2014, New Jersey established a stable source of funding for the preservation and stewardship of open space, parks, farms, historic and flood prone areas by dedicating four percent of existing corporation business tax (CBT) revenues to preservation and environmental programs through fiscal year 2019. From fiscal year 2020 moving forward that dedication is six percent.

In 2016 the "Preserve New Jersey Act" (P.L.2016, c.12) was passed implementing the constitutional dedication of CBT revenues as approved by the voters in 2014 and the Preserve New Jersey Act Preservation fund was established. In 2019, the Governor signed P.L. 2019, c.132 which supplemented and amended the Preserve New Jersey Act, establishing funding allocations for the constitutional dedication of CBT revenues for the State's open space, farmland, and historic preservation programs for fiscal year 2020 and thereafter. Nonetheless, the Township is limited, due to its tax ratable base, in its ability to raise funds for farmland preservation efforts.

The County's Farmland Plan concluded that current staffing level is not adequate for the long-term needs of a vital and growing program. The County already has plans increase the use of technology that will make the current process more efficient and free-up existing staff time for other priorities. One particular area of the program that could benefit from additional staffing is the area of outreach, especially as new programs and funding mechanisms are developed. While there is no lack of applications and interest in the preservation program, if the County and municipalities are to be successful in any future efforts for a new dedicated tax through referendum, additional efforts for education and outreach will be needed in concert with the CADB, Open Space Advisory Committee and others.

The 2019 amendment to the "Preserve New Jersey Act" provides a permanent source of funding for farmland preservation. The Township should continue to strengthen its association with the county and state, and forge new partnerships when such opportunities become available. These discussions may include fund leveraging through the use of IPAs, and complementary land use tools such as TDR.

Chapter 6 - Economic Development

6-1 Plans and Initiatives

Agricultural economic development strategies and program implementation are, by and large, outside the scope of the resources of a small rural township such as Alloway Township.

The Township does, however, strongly encourage its farming community to assume leadership roles and to participate in demonstration and model programs as well as traditional initiatives recommended by the State Department of Agriculture, the County Board of Agriculture, Rutgers The State University Cooperative Extension, and the County of Salem.

The Salem County Board of Agriculture is the grass roots organization that represents commodity groups, shares research and education, develops policy, and works with Cooperative Extension, the NJ Department of Agriculture, and NJ Farm Bureau to develop and implement policies and program, as well as marketing initiatives.

The Alloway Township Committee, Planning Board, and Agricultural Advisory Committee are committed to adopting ordinances and policies that enhance the agricultural industry and farm profitability in the Township, county, and region.

Alloway Township strongly supports the strategies associated with agri-tourism, consumer promotion, and industry education.

The elected officials and farm families in Alloway Township take part in various agricultural tours, demonstration projects, the Farm-City Breakfast, the Salem County Agricultural Fair, renewable energy efficiencies on farms, the Jersey Fresh marketing and quality grading programs, farmer markets, u-pick operations and other programs.

6-2 Consistency with State and County Planning Efforts

The agricultural industry is recognized in the *New Jersey State Development and Redevelopment Plan* as an important industry that has deservedly been enhanced and sustained through state and local policies and actions. Active and productive farming, not simply land preservation, has environmental, educational, and economic

benefits. Additionally, the New Jersey Department of Agriculture (NJDA) has incorporated economic development concepts into nearly all of its programs and planning efforts. The 2006 *Agricultural Smart Growth Plan for New Jersey* recognizes that economic development can stabilize the active agricultural community and foster new farms by facilitating farmer investments and creating new markets for goods.

Each year, the delegates of the State Agricultural Convention endorse economic development strategies for different sectors of New Jersey's food and agricultural industry. The latest document, *New Jersey Department of Agriculture 2009 Economic Development Strategies*, lists 100 strategies over 10 key sectors, including horticulture, produce, dairy, aquaculture, field crops, livestock, organic farming, equine, wine production, and agritourism. Many of the strategies involve enhancing promotional activities, ensuring the quality and health of agricultural and food products, and encouraging more direct marketing to shorten the chain between producer and consumer.

In view of recent agricultural production in, the strategies related to field crops, horticulture, livestock and poultry, and equine are particularly important to Alloway. For example, one of the strategies for enhancing the horticultural industry is for the state's Department of Agriculture to work with growers and independent garden centers and nurseries to strengthen their efforts to promote *Jersey Grown* products with advertising materials, such as point-of-sale materials. In terms of livestock and poultry, the strategy to support the sale and marketing of locally produced poultry meat and eggs could be advantageous to Township farmers. These strategies could be promoted on behalf of farmers by the Alloway Agricultural Advisory Committee. Among field crop strategies, one is to work with Rutgers Cooperative Extension and NRCS to provide regional producer workshops that will emphasize the benefits of good pasture and cropland management and preservation of water quality. There are numerous examples of these practices in Alloway that could be used to showcase the benefits of these best management practices.

6-3 Existing Programs

This section describes existing farm support and economic development initiatives that are undertaken by a multitude of organizations and agencies, including the NJDA, USDA, nonprofit and industry groups, and companies.

6-3.1 Farmer Support

Farm Link Program. The Farm Link Program is run by the New Jersey State Agricultural Development Committee and provides services and support to farmers at all stages. One of the program's objectives is to match farmers seeking access to land with landowners looking to lease or sell their farmland. Those looking for access to land are typically young or first-time farmers or experienced farmers seeking to expand or relocate their operations. The program also helps to arrange partnerships, apprenticeships, and work-in arrangements. Another service offered by the Farm Link Program is assistance in estate or farm transfer planning. The transference of a family farm or agricultural business can be a difficult task due to legal, tax, and other issues. The Farm Link Program provides a number of resources for estate and farm transfer planning and has developed a publication designed for farmers preparing to transfer farm ownership to the next generation, "Transferring the Family Farm: What Worked, What Didn't for 10 New Jersey Families."

New Farmers and Farmer Education. The goals of the Rutgers New Jersey Agricultural Experimental Station (NJAES) Cooperative Extension are to "ensure healthy lifestyles; provide productive futures for youth, adults, and communities; enhance and protect environmental resources; ensure economic growth and agricultural sustainability; and improve food safety and nutrition." The Cooperative Extension's Department of Agricultural and Resource Management provides assistance, information, and consultation on issues related to agriculture, the environment, and natural resource management, as well as educational programs on increasing farm productivity. The New Jersey Farm Productivity Enhancement Classes operate through a grant from the New Jersey Department of Labor and address topics such as improving profitability and cost management, English as a second language (ESL), business communications, farm equipment and worker safety, computer skills, and estate planning (Rutgers NJAES Cooperative Extension (http://njaes.rutgers.edu/extension).

Northeast Organic Farmers Association of New Jersey (NOFA-NJ). The Northeast Organic Farmers Association of New Jersey (NOFA-NJ) is a nonprofit organization that promotes organic farming in the state. NOFA-NJ has certified agricultural products in the state since the 1990s, and it received accreditation to certify to USDA standards in 2002. In addition to third-party organic certification, NOFA-NJ promotes sustainable agriculture through outreach, research and advocacy, and education and development programs. Some of the organization's outreach programs include promotional exhibits at agricultural and environmental

events, the publication of the *Organic News* quarterly newsletter, media outreach, public tours of organic farms, a *Garden to Table* conference for gardeners and the general public, and their informational website available at www.nofanj.org. NOFA-NJ's education and development activities include peer-to-peer educational meetings and an annual conference, a small grant program for farmer-led educational initiatives, a program for people aspiring to start a small farm, information and referral regarding sustainable agricultural practices, and scholarships and sponsorships of leadership development programs in agriculture. NOFA-NJ also conducts research and advocacy work in collaboration with foundations, institutes, universities, and other organizations (NOFA-NJ, http://www.nofanj.org).

The New Farm. The New Farm is a project of the Rodale Institute, an organization that encourages "regenerative agriculture" through research, outreach, and training. The New Farm website is an online magazine and resource inventory designed to provide organic and sustainable farmers with information on production, marketing, research, certification, weed and pest management, technology, and other resources. The website includes a number of content areas, such as a frequently updated organic price report; discussion forums; a directory of websites, publications, and agencies; a directory of farms, stores, buyers, and food businesses; classifieds; a directory of organic certifiers; a guide to research publications from the Rodale Institute; and online training programs (The New Farm, http://www.newfarm.org).

Financing Services and Loan Programs. Farmers need assistance in securing financing to invest in their businesses, buy equipment, expand land holdings, erect farm buildings, and supply housing. NJDA provides a list of grants and other financial assistance opportunities in the areas of agriculture, conservation, and rural development. These include Soil and Water Conservation Grants, Farmers Market Promotion Grants, New Jersey Junior Breeder Loans, and Value-Added Producer Grants. There are also a number of programs providing financial assistance for green energy initiatives, skills training, and environmental management (http://www.state.nj.us/agriculture/financialassistance.htm).

USDA-Farm Service Agency. The USDA'S Farm Service Agency (FSA) works to stabilize commodity prices in the agricultural industry for both farmers and consumers by financially helping farmers adjust to demand. The FSA has offices on the federal, state, and county levels that administer and manage farm and conservation programs, support loans and payments, and provide disaster relief (http://www.fsa.usda.gov).

Additionally, local governments can increase the amount of quality affordable housing for those employed in agriculture by leveraging federal and state funding. For example, the USDA Rural Development Housing Program and the U.S. Department of Housing and Urban Development (HUD) offer a number of loan and grant programs for individuals and families in rural areas. One of these is the USDA's Farm Labor Housing Program, which provides low-interest loans and grants for the development or improvement of housing for those employed in agriculture (http://www.rurdev.usda.gov/rhs/mfh/brief_mfh_flh.htm).

The private sector has also recognized the importance of helping farmers find financing. Whole Foods Market has created the privately funded Local Producer Loan Program, from which \$10 million in low-interest loans will be awarded to farmers producing food near Whole Foods stores throughout the country.

First Pioneer Farm Credit. The First Pioneer Farm Credit is a cooperative that offers loans, insurance, business consulting, and other financial services to people in the agricultural industry in six states in the Northeast, including New Jersey. In addition, the First Pioneer Farm Credit lobbies for legislative and regulatory issues related to agriculture (http://www.firstpioneer.com).

Agricultural Marketing Resource Center. Funded in part by USDA Rural Development, the Agricultural Marketing Resource Center (AgMRC) is a national virtual resource center providing the latest information on value-added agricultural enterprise development. The center has expertise in more than 150 different commodities and products. It also provides information on market trends in the food, fiber, pharmaceutical, energy, and tourism industries. Additionally, the website includes information on business creation and operation, current research, and other resources for value-added agriculture.

6-3.2 Agricultural Promotion, Markets and Sales

Jersey Fresh. The Jersey Fresh marketing campaign has existed for over 20 years and recently acquired a new slogan: "Jersey Fresh—as Fresh as Fresh Gets." The Jersey Fresh brand has been locally promoted in a number of ways, including a "Proud to Offer Jersey Fresh" signage program at participating restaurants. The program has been extended to include Jersey Grown, Jersey Bred, and Jersey Seafood brands. Point-of-sale promotional materials are available through the NJDA. The Jersey Fresh program should continue to be promoted on the local, state, and regional level.

Community Farmers Markets. Direct marketing through community farmers markets can be profitable and rewarding for farmers, while providing consumers with fresh, locally grown produce and other agricultural products. NJDA provides assistance for setting up farmers markets and maintains an online guide of their locations. Although New Jersey has very high rates of direct marketing compared with other states, these opportunities can be further expanded. Direct marketing allows proceeds to go directly to the farmer instead of to a chain of middlemen. It can also be very rewarding to the farmer to have immediate contact with the consumer. The creation of more farmers markets or the development of a central market place could expand the potential of direct marketing.

Salem County has two farmers markets, Cumberland County has three, Camden County has six, and Gloucester County has one, as listed below in Appendix B-1

Agritourism, Roadside Markets, and Farm Stores. Agritourism involves establishing farms as tourist destinations with educational, recreational, and commercial potential. Agritourism can take on many forms, from to bed and breakfasts, U-pick farms, cider mills, corn mazes, hay rides, petting zoos, horseback riding, farm tours, wine tasting, and farm festivals, to Monmouth County's Farmland/Scenic Preservation Tour Guide, which points out nurseries, orchards, farm markets, preserved farmland, historic places, and scenic vistas on an approximate 60-mile route. Agritourism benefits farmers by supplying an opportunity for additional income, particularly during slower periods between harvests. Agritourism also serves to reinforce the agricultural identity and rural character of a place. Through agritourism, schoolchildren, as well as adults, can learn about the process of food production and the importance of protecting their local food resources. Roadside markets and farm stores are other ways that consumers can purchase locally grown produce, flowers, and other agricultural products directly from the farmers. See Appendix B-1.

Direct Sales to Supermarkets. Several supermarket chains with stores in Cumberland County promote local produce, although definitions of "local" can range in meaning from "within a county" to "within 300 miles of New Jersey." A large barrier to providing local commodities to mainstream supermarkets is that farms must be willing to deliver products themselves and be able to provide quantities large enough to meet the needs of the supermarket. Brokers (middlemen) and distribution centers have traditionally filled

this need, although a lack of "buy local" promotions has prevented higher profits from being passed on to the producers.

Direct to Restaurant Sales. The Jersey Fresh program links interested restaurants with local farmers through its Hospitality Industry Program (NJDA Economic Development Strategies 2007). The Restaurant Association of Southern New Jersey, SJ Hot Chefs, promotes restaurants working with local farmers. SJ Hot Chefs showcases local farmers working with restaurants to create unique dishes in the annual "Farm to Fork" event.

Institutional Purchasing Programs. Institutional purchasing can provide a long-term contract, predictable demands, and higher profits to a local farmer. NJDA coordinates state purchases with local producers.

6-3.3 Agricultural Support Businesses

Southern New Jersey is well served by agricultural support businesses, such as farm supply stores and product distributors and processors. Indeed, the number of businesses in Salem and adjoining Counties that rely on agriculture or serve agricultural needs is quite astounding. Refer to Appendix A for lists of these businesses. Some of the economic value of these operations has been compiled by the federal and state Departments of Agriculture, but most information pertains to employment figures. A more comprehensive assessment of the significance of the non-producer agricultural industry in southwest New Jersey would be beneficial to understanding the value of farming more fully.

6-3.4 Research and Innovation: Identifying Emerging Trends

Rutgers New Jersey Agricultural Experiment Station. The New Jersey Agricultural Experiment Station (NJAES) is an institute of Rutgers University, which is New Jersey's Land Grant college. NJAES works to enhance the state's agriculture, environment, food safety, public health, and community and youth development. At its Agricultural Research and Extension Center in Upper Deerfield, researchers do trial plantings and other investigations on plant varieties, pest control, and many other agricultural management practices. This center also generates and dispenses research applicable to the production of high-quality vegetable crops, ornamentals, field crops, and tree and small fruits, with special emphasis on crop protection and integrated pest management. The center stimulates

the production of crops with maximum benefit to the New Jersey economy and minimum risk to the environment.

The experiment and research stations are the locations for research. The Cooperative Extension Program of NJAES is the branch that serves as the educational resource for the agricultural industry and the public. The Rutgers Cooperative Extension program has offices in each of New Jersey's 21 counties that support the local agricultural industry through agricultural agents, along with staff that assist homeowners and the general public. The Salem County Cooperative Extension office is located on Cheney Road in Woodstown (Pilesgrove Twp.) and provides a wide array of services to farmers.

Food Innovation Center. The Rutgers Food Innovation Center (formerly the Food Industry Research & Extension Center) was created in 2001 by the New Jersey Agricultural Experimental Station at Rutgers University. Its mission is "to stimulate and support sustainable economic growth and prosperity to the food and agricultural industries in the New Jersey region by providing businesses with innovative research, customized practical solutions, resources for business incubation, and a trusted source for information and guidance." A new 23,000 square foot facility was opened in 2008 in Bridgeton that includes state-of-the-art food processing, packaging and laboratory space. In addition, the Food Innovation Center offers informational seminars and consulting services to a wide range of food businesses.

Agricultural Innovation Fund. According to the NJDA Agricultural Smart Growth Plan for New Jersey, the Agricultural Development Initiative, implemented by the New Jersey Department of Agriculture, proposes the creation of an Agricultural Innovation Fund "for the marketing and development of the food and agricultural industry to ensure that it survives and grows in the rapidly changing marketplace, with participation in the fund tied to a commitment to continuing agricultural operations." This fund could help farmers faced with rising production costs by providing equity investment to fund large-scale projects, offering a revolving low-interest loan fund, providing a loan guarantee program, and acting as leverage for federal cost-share programs.

6-4 Potential Strategies and Anticipated Trends

This section discusses new economic development strategies that Alloway Township could consider implementing or encouraging. Anticipated trends relevant to the future of agriculture in New Jersey, Salem County, and Alloway Township are also

examined. A number of other farmland preservation plans and resources from departments of agriculture, including the NJDA *Economic Development Strategies 2007*, were consulted for these strategies, which are intended to enhance the economic strength of the agriculture industry.

6-4.1 Farmer Support

Alloway Township enjoys a diversity of agricultural activity including farms that raise livestock, grain crops, fruits and vegetables. In order to determine the investments that are most important to agricultural viability in the Township, the Agricultural Advisory Committee will explore the benefits of conducting a farmer survey. This survey could provide important information regarding the need for farm-related investments, and identify other tools and resources that would benefit local farmers.

Tax Incentives for New Farmers. To make it easier for individuals to enter the agricultural industry, financial incentives and tax policies could be altered. For example, young farmers could be helped by tax incentives given to retiring farmers for the conveyance of land or farm equipment. Also, agricultural tax reform to address inflated land value and rental rates could help beginning farmers who have limited financial means. Some states offer tax incentives to landowners who rent to beginning farmers or ranchers. Alloway Township could support such changes at the state and federal levels.

Agricultural Training and Education. Training and technical assistance related to the agricultural industry could be created or expanded. The NJDA's Agriculture Development Initiative encourages the creation of labor resources and the training of those employed by agriculture. Agricultural education could be created or expanded at the secondary, county, college, and university levels. The development of a farm directory of those involved in agriculture could be useful as a tool for marketing and networking.

Promote the Value of Agriculture. Efforts could be made in schools and for the general public to inform residents of the value of agriculture for the local economy, environment, and quality of life. The creation of a farm festival to promote locally grown products could generate additional revenue, as well as instill pride in the area's agricultural heritage.

Land Use Regulations. The local agricultural industry could be enhanced and enlarged through simplifying the permitting, licensing, and land use planning and regulation processes to be sensitive to agricultural needs. Salem County can discourage municipalities from adopting ordinances that impede farmers, such as restrictions on fences or limitations on operating at night.

Farmer Buying Cooperatives. The formation of farmer cooperatives has been useful in many places to increase financial security for farmers. Farmer cooperatives help their members through processing and marketing commodities, furnishing farm supplies, and offering credit and other financial services. In addition to strengthening farmers' economic viability and reducing financial risk, participation in farmer cooperatives provides greater control over the production and distribution system and increases the bargaining power of farmers.

6-4.2 Direct Marketing

Marketplace Changes. New and emerging trends in agricultural markets should be identified to respond to changing opportunities. For example, evolving demographics in the state have created a marketplace for new ethnic crops, such as bok choy and edamame, or tomatillos and jalapeno peppers. Grain alternatives to wheat, such as spelt or kamut, are also increasing in market demand. This could be expanded through coordination with research through Rutgers Cooperative Extension and by better communication between the farm community and vendors about the availability of or need for new crops.

Value-added Products. The development or expansion of value-added specialty goods, such as cheeses, cultured or heirloom vegetables, wine, micro-brewed beer, soap, woven goods, or other niche products, can be promoted to local markets in New Jersey and the adjacent metropolitan areas. The NJDA also recommends the evaluation of CO₂ flash freeze applications for vegetable and fruit products and their potential for institutional markets.

Community Supported Agriculture. Community Support Agriculture (CSA) allows a consumer to buy a share, or prepay, to receive a weekly or biweekly supply of produce. A CSA enables a farmer to operate within a known cash flow, predetermine a customer base, diversify crops, reduce waste, reduce risk, and avoid going into debt at the beginning of a season. Customers can benefit not only from the interaction with a local farmer, but also with understanding how food is grown. Because CSA customers come to

the farm to pick up weekly or biweekly shares of food, farmers can enjoy some of the benefits of participating in a farmers market, like interacting with customers and obtaining higher profits from direct marketing, without losing money to transportation and spoiled and bruised produce. Additionally, a small amount of land can yield many customer shares.

There are two CSAs in Salem County (Philly Chile Company Farm in Monroeville and Adi Farms in Pittsgrove) and two in Gloucester County (the Muth Family Farms in Monroe Township and Red Oak Ranch in Franklin Township). The Muth Family Farms has about 250 members in its CSA program, with 150 people on a waiting list.

Institutional Purchasing. Sales directly to institutions, such as schools, hospitals, restaurants, hotels, or other public or private institution, need to be encouraged. The School Lunch Program has purchased New Jersey produce every year between 2001 and 2007; and state purchases of produce grown in New Jersey totaled \$3 million in 2006.

6-4.3 Research and Innovation: Identifying Emerging Trends

Promote Agricultural Management Practices. By encouraging agricultural management practices and assisting farmers with the development and implementation of conservation plans, townships can assist profitable farming operations while protecting their valuable natural resources.

Incorporate Agricultural Land in the Recycling of Organic Material. Agricultural land can be used appropriately for the recycling of nonfarm generated biodegradable and organic materials. Using these nutrient-rich materials on farmlands prevents them from going to waste in a landfill.

Organic Farming. Organic foods represent one of the fastest growing and most profitable segments of agriculture. For produce, organic means farming without the use of conventional pesticides, radiation, or additives, and for livestock, organic signifies that the animals did not receive growth hormones or antibiotics. Organic farming can be encouraged both for responding to growing consumer demand as well as for promoting more environmentally sustainable farming practices. The affluent market in New Jersey and its surrounding metropolitan areas provides a wide market for organic products, particularly locally grown ones.

The NJDA recommends the branding of *Jersey Organic* to promote the higher value of locally grown organic food. The USDA regulates the certification of organic products, and farms in New Jersey may receive USDA organic certification through NOFA-NJ, as previously described. There are federal funds available through the USDA to help farmers offset the cost of certification by up to 75 percent. For farmers in the process of switching to organic methods but who have not completed the three-year qualifying period for certification, the NJDA offers a state program that can label products "transitional sustainable" so farmers can begin benefiting from the higher market value of organic foods.

Alternative Energy. The NJDA's Agriculture Development Initiative encourages the production of alternative fuel sources, such as ethanol, biodiesel, biogas, and biomass. To refine these fuels from agricultural products, such as soybeans, corn, and waste stream products, local facilities would need to be established. Currently, there are efforts in the state to construct an ethanol plant and biodiesel production facility, which would open major markets for corn and soybean production and increase the selling price for these commodities. The potential for wind or solar energy production on agricultural land could also be explored.

6.5 Actions for Utilizing Economic Development Initiatives

Agricultural Advisory Committee. A stronger connection and increased communication could be encouraged between Alloway's Agricultural Advisory Committee and the Salem County Board of Agriculture, as well as the SADC, to represent the agricultural community within the Township.

Economic Development Planning. The agricultural industry should be incorporated in the economic development plans of all municipalities, counties, and other state agencies. Members of the agricultural industry can also be included in local and regional business organizations and economic development agencies. Traditional business support systems can also be enlarged to integrate agriculture.

Legislative and Regulatory Initiatives. The NJDA's Agriculture Development Initiative proposes that municipalities and local agencies attempt to influence legislative and regulatory initiatives that impact the bottom line of farmers and other producers, such as taxes, income averaging, and other issues, particularly in the regulatory arena where farming costs are affected.

Chapter 7 - Natural Resource Conservation



Stabilizing and fostering an active and productive agricultural industry is critical to retaining viable farms. Facilitating investments in agricultural infrastructure supports, maintains and expands the business of farming. At the same time, identifying and facilitating the creation of new markets helps farmers access an ever-changing marketplace.

7-1 Natural Resources Conservation

Alloway Township supports all policies and initiatives of the Natural Resources Conservation Service and Soil Conservation District.

Alloway Township and the Environmental Commission created an Open Space Inventory on January 2006 and an Environmental Inventory in 2000. These reports are important in identifying significant environmental features, natural systems, and open spaces. This vital information serves as an inventory and collective reference for land use strategies, conservation, and preservation goals.

Conservation is vital to farm viability, and there are a variety of conservation programs available to Salem County farmers, including the SADC, NJDEP, and the NRCS. The State Agricultural Development Committee provides cost-sharing grants to landowners in the permanent or Term Preservation Programs to fund approved soil and water conservation projects. These projects not only protect soil and water resources, but increase productivity and profitability for the farmer. Projects include terrace systems; diversions; water impoundment reservoirs; irrigation systems; sediment retention, erosion or water control systems; drainage systems; animal waste control facilities; and land shaping and grading.

7.1.1 Natural Resources Conservation Service

The Natural Resources Conservation Service (NRCS), formerly known as the Soil Conservation Service (SCS), provides technical assistance to private land owners and managers to conserve their soil, water, and other natural resources. A relatively small government agency in the US Department of Agriculture, its mission is to improve, protect, and conserve natural resources on private lands through voluntary cooperative partnerships with local and state agencies. The NRCS has broad technical expertise in animal husbandry, ecological sciences, engineering, resource economics, and social sciences. The agency also provides expertise in soil science and the leadership for soil surveys and for the National Resources Inventory, which assesses natural resource conditions and trends in the United States.

NRCS's assistance is fitted to the natural resource needs of the farmer. Staff members are available to work with farmers to help identify their conservation goals and then craft appropriate conservation plans to meet those goals. NRCS also provides cost-sharing and financial incentives for programs, such as the Wildlife Habitat Incentive program (WHIP) and the Environmental Quality Incentive program (EQIP), both of which are discussed below.

The NRCS field office that serves Salem County is located at 51 Cheney Road, Suite 2, Woodstown, NJ 08098.

7.1.2 Soil Conservation District

The State Soil Conservation Committee (SSCC), a part of the New Jersey Department of Agriculture's Division of Agriculture and Natural Resources, is another relevant organization. It strives to increase voluntary conservation practices among farmers, ranchers, and other land users. Among other responsibilities, the SSCC administers natural resource conservation programs and provides technical information on best management practices for farmers, ranchers, and other conservation-minded agricultural producers. The programs are implemented by local Soil Conservation districts. These are special-purpose political subdivisions of the state charged with implementing natural resource conservation and assistance programs. The districts' jurisdictions follow county boundaries and they are locally governed, although they are not county government agencies.

The role of the Cumberland-Salem Soil Conservation District, which serves Alloway Township, is to oversee a range of soil conservation and water quality actions, prevent flooding, safeguard streams and reservoirs, foster wildlife habitat, and address natural resource impacts from urban growth. Detailed advice on planning and establishing agricultural best management practices (BMPs), such as terraces and grassed waterways to help control erosion and protect water quality, is at the core of its mission.

The organization regulates certain construction activities by reviewing and certifying plans for soil erosion control on residential and commercial construction sites and for grading and demolition and other projects that disturb more than 5,000 square feet of soil. Districts conduct inspections and have various regulatory and enforcement powers to ensure that these sites are maintained in compliance with the certified erosion control plan.

7-2 Natural Resource Protection Program

Alloway Township strongly encourages farmer participation in the SADC's Soil and Water Conservation Grant Program, the various federal conservation programs, and the NJDEP Landowner Incentive Program.

The Landowner Incentive Program (LIP) that encourages the establishment of native grassland habitat. The LIP provides private landowners with financial and technical assistance. It is a cost-share program where applicants are required to provide a minimum of 25 percent of the program's total cost. Projects must be maintained for at least five years with documented measurable results. Eligibility for funds includes private landowners as well as individuals, non-profit organizations and corporations with a documented long-term lease on private property (possessing a minimum of five years remaining on their lease agreement). In addition, applicants will be required to implement a project as outlined in the management agreement. Applicants must also be willing to sign a project agreement and management plan with the Division of Fish and Wildlife.

7-3 Water Resources, Waste Management, Energy Conservation Planning, Outreach and Incentives

Alloway Township relies on the Extension Service, the County Board of Agriculture, New Jersey Farm Bureau, the NJ Department of Agriculture, and the Natural Resources Conservation Service for guidance in policies and programs in these areas. The Township Committee and Planning Board support initiatives to enhance the agricultural industry that require policy change.

A number of local organizations exist to support agriculture through natural resource conservation. Among these are the Cumberland-Salem Soil Conservation District, and Rutgers Cooperative Research and Extension of Salem County. In addition, the USDA Farm Service Agency and the USDA Natural Resources Conservation Service provide financial and technical assistance to Salem County farmers through a wide variety of programs. All of these organizations play a key role in keeping Salem County agriculture a viable and economically sound industry.

The Cumberland-Salem Conservation District provides assistance with agricultural conservation planning, including the development of conservation management plans using best management practices (BMPs) for soil erosion and sediment control, water quality improvement, and non-point source pollution control. The Conservation District can also help farmers secure water use allocations, better manage irrigation water and stormwater and provides guidance concerning the application of organic materials (animal waste, leaves, grass clippings, food processing waste and sludge) on agricultural lands.

Agriculture can have several benefits for a watershed aside from the economic and cultural benefits described above. These benefits include:

Soil Conservation. Management practices employed on farms reduce soil erosion and the delivery of eroded sediments to local water bodies. Soil erosion represents a loss of valuable top soil from cropland and other areas. Furthermore, eroded sediments can carry attached chemicals that can act as pollutants to water bodies.

Water Quality Protection. As rain water percolates into the soil, many potential pollutants that may have been picked up from the atmosphere or the land surface are removed by the action of the soil, plants, and microbes in the soil. It should be noted, however, that some pollutants can move with water through the soil to water bodies or groundwater. Notable examples include nitrogen in the form of nitrate and some herbicides.

Flood Prevention. Having significant permeable areas in a watershed allow precipitation to infiltrate into the soil where it moves more slowly to local water bodies, reducing the chance of downstream flooding.

Groundwater Recharge. Some portion of the water that infiltrates the soil will move to deeper groundwater, where it can serve as a reserve for drinking and irrigation water.

The Salem River Watershed is the largest watershed in Salem County covering 115 square miles and 13 of the County's 15 municipalities. Life and livelihoods in Salem County depend on an adequate, clean, accessible supply of water. Water irrigates crops and fields, fueling an agricultural industry that accounts for many jobs in Salem County. Waterways and surface water bodies are a source of fun and recreation. Salt marshes and estuaries are rich habitats that attract a variety of plants and animals many enjoy for sport and viewing. Water continues to allow human habitation by supplying household spigots for washing, bathing, drinking and cooking. Conflicts associated with water use and accessibility by the many interests who need water for their health and economic survival are increasing.

The County has encountered problems with water supply for drinking, agricultural use and recreation. Salinity is creeping into drinking water supplies. Saline water cannot be used to irrigate most crops or serve as drinking water for pasture animals or humans. Keeping fresh water from potential sources that may introduce salt is important to agricultural producers as well as water purveyors. Over-pumping an underground aquifer allows saltwater intrusion into reservoirs of freshwater. Elmer Borough has municipal wells drilled to a depth of 500 feet, yet the salt count has continued to increase in the well. One survey respondent recommended that water allocations should determine where growth should be permitted. However, planning boards in New Jersey cannot deny development applications based on water availability.

Fresh, as opposed to saline, water for irrigation and household water use primarily originates from groundwater aquifers. When storm water runoff drains directly into streams from impervious surfaces, the valuable fresh water flows directly from the streams to the Delaware River and into the Atlantic Ocean. Vegetated lands slow the flow of rainwater into streams and absorb water into the ground. During the water's journey through the ground, soil, sand and rocks scrub many contaminants from water before it enters groundwater reserves. Development on aquifer recharge sites prevents rainwater from seeping into the soil to replenish these underground pools. Key aquifer recharge sites need to remain undeveloped to protect freshwater quality and quantity.

For Salem County's farmers, access to water is critical. The amount of land that requires irrigation has increased by more than a third (37%) over the ten years. Water allocation is a serious issue for farmers throughout the County. Some farmers irrigate their crops with water pumped from surface water bodies. Comments received through the public workshops revealed the agricultural community's concern about

two particular actions taken by the New Jersey Department of Environmental Protection (NJDEP) that affect Salem County. Proposed new rules change the procedures for granting water allocation permits. The new rules are requesting that agricultural producers submit more information and more definitively describe their water use which is expected to increase the costs of these water allocation permits for agricultural products. At the public comment sessions farmers testified that they were shouldering an unfair percentage of the fee increase and that developers were not paying their fair share. Also, the NJDEP has designated Salem County an emergency drinking water supply source for the state in its state Water Supply Plan. According to the plan, Salem County is an emergency drinking water supply source for the western metropolitan areas during drought conditions. If water is piped out of the county, farmers are concerned that there will not be enough water to maintain their farms, jeopardizing their livelihood. This is particularly pertinent as news of the current droughts in Alabama, Florida and Georgia are a constant reminder of potential conflicts.

Water is critical to the success of an agricultural operation. Any rising costs associated with essential irrigation of crops will impact the profit farmers realize for one growing season and the investment they need to make for the next season. Salt tainting freshwater supplies is of concern to municipalities that need to supply residents with reliable, safe drinking water. As Salem County continues to encourage industrial and residential growth along the Delaware River coast, reliable access to fresh water will be a critical concern of potential investors. Quality and quantity of fresh water naturally delimit growth. Land preservation is one way to invest in a consistent flow of fresh water, and prosperity, to Salem County residents and growers.

Wildlife Habitat. A variety of land uses on farms create diverse habitats for an assortment of wildlife. These habitats may include forested land, wetlands, pastures, and vegetated areas along streams.

The USDA Farm Service Agency and Natural Resources Conservation Service offers assistance through the Environmental Quality Incentives Program (EQIP), Wildlife Habitat Incentives Program (WHIP), the Wetland Reserve Program, and the Conservation Reserve Enhancement Program (CREP). These programs assist farmers to install conservation practices, establish wildlife habitat, and adopt best management practices. In addition, the Environmental Quality Incentives Program helps livestock farmers address animal waste management on their farms. EQIP also offers assistance with energy conservation planning and practices. Both the FSA and

NRCS do extensive outreach to "get the word out" to farmers about program details and deadlines.

The US Forest Stewardship Program is an additional source of preservation for forested lands on active farm properties that may not qualify under the other programs. The United States Forest Service sponsors the Forest Stewardship Program. This program supports landowners whose property has a woodland management plan that recognizes and manages the wetlands, wildlife, aesthetics, soil and water in addition to the woodlands on the property. This program, when fully funded, offers landowners cost share initiatives to allow the landowners to fully follow the guidelines in their woodland management plan. In New Jersey, the state farmland tax program and the U.S. Forest Service program have merged to allow one planning document for the landowner where the stewardship plan meets the state tax code and eliminates conflicts between the two. Increasing enrollment of landowners in this merged state-federal program will ensure increased protection of the natural resources for an extended period; the minimum is a ten-year management plan. This does not ensure preservation of the land in perpetuity, but it does allow recognition of the importance of the land value and stewardship of the property for a longer period of time.

In Salem County there are 6,987 acres of farmland currently enrolled in the U.S. Forest Service Forest Stewardship program. In 2006, the number of applicants to the stewardship program is 136. Over the past year, the number of farms in the southern region of New Jersey (which includes Salem County) under the stewardship program has increased. However, farms applying to the stewardship program have been getting smaller and more fragmented than previous applicants. The rise in the number of farms and the small drop in acreage may be attributed to the development pressure facing the entire region.

Salem County's Open Space Preservation Plan discusses a three pronged approach to land preservation. One of these strategies is to surround each waterway with a buffer of natural vegetation. Implementation of this plan could include zoning strategies at the municipal level to better protect and preserve the adjacent to the County's waterways and encourage better infiltration of stormwater runoff.

Strategies for conservation that does not adversely or create an unbalanced impact on the farm community should include new approaches to evaluating development decisions based on water access so that allocation may better align resource capacity with development plans. Also, developers must be held to similar standards that impact natural resources as farmers. For example, developers that plant water-consumptive grass or landscaping should be required to file for water diversion permits like the farmers.

Recognition by farmers that they are stewards of Salem County's drinking water and assisting them to apply water conservation and quality methods will help keep contaminants out of the aquifers. Such methods can be part of the outreach programs already in place by the RCRE and others. To reward those landowners who enroll their lands in the farmland preservation program and implement Best Management Practices, making their land's aquifer recharge areas into perpetuity, the County could consider allowing them priority access to water for irrigation or other farm use.

Another strategy is to make a concerted effort to work with state officials to recognize the importance of water for the agricultural industry in the county. A recommendation is for the state to limit or cap water withdrawal for emergency purposes.

The Natural Resource Conservation Service has a "river friendly" program that awards certificates to farmers who manage their farms to protect and enhance water resources. According to the NRCS river-friendly farms reduce soil erosion so sediment does not enter waterways, reduce fertilizer to minimum amounts needed to prevent leaching into water, provide essential vegetative habitat along water bodies to help protect aquatic organisms, apply pesticide and other control methods at appropriate times based on crop need, and irrigate crops only when necessary to help conserve water.

Waste Management

The management of livestock waste has serious implications for the quality of ground and surface waters. Unrestricted, these wastes can cause serious water-quality problems by spreading harmful microorganisms into water sources to the detriment of humans, farm animals, and the ecosystem as a whole.

Of particular concern are Animal Feeding Operations (AFOs) and Concentrated Animal Feeding Operations (CAFOs). AFOs include all facilities where animals are stabled or confined and fed or maintained for a total of 45 days per year. CAFOs are classified as any operations with more than 1,000 nondairy cattle, 700 dairy cattle, 2,500 swine, 500 horses, or other animal populations. An AFO operation, even if it does not reach this size threshold, can also be considered a CAFO if it discharges

waste into state waters or ecologically sensitive areas. CAFOs are more likely to cause water pollution than other types of operations due to their size alone.

Mismanagement of animal waste has the potential to cause large amounts of soil and groundwater contamination via introduction of bacteria, such as fecal coliform, a known contaminant from animal farming operations. Some waterborne pathogenic diseases include ear infections, dysentery, typhoid fever, gastroenteritis, and hepatitis A.

The New Jersey Department of Agriculture (NJDA) has developed Animal Waste Management Rules to address the issue of nonpoint source pollution emanating from animal wastes. Under these rules, any farm with at least eight Animal Units (AU) [1 AU = 1,000 pounds of live animal weight], or any farm that receives or applies at least 142 tons of animal waste annually, must develop and implement a self-certified Animal Waste Management Plan. Operations with Animal Densities (ADs) greater than one AU per acre will be required to develop and implement a high density Animal Waste Management Plan and have it reviewed to ensure conformance with the New Jersey Field Office Technical Guide (NJ-FOTG). Operations with 300 or more AUs, regardless of animal densities, will need to develop and implement a Comprehensive Nutrient Management Plan (CNMP) and be certified by the NJDA. Operations with one to seven AUs or those receiving or applying less than 142 tons of animal waste per year, are encouraged, but not required, to develop a self-certified Animal Waste Management Plan.

Energy Conservation

Promoting increased energy conservation and renewable, local energy is one of the emerging priorities of New Jersey. Rising energy costs and continued improvements in technology have renewed interest in finding alternatives to supplement electric use on farms. As new energy technologies develop incentive programs become available to help make these alternatives more mainstream.

With respect to energy generation on farms, Chapter 213 of P.L. 2009, adopted in early 2010, outlines policy for energy generation on preserved farms and on farms as businesses that have farmland tax assessment. It stipulates that energy through solar, wind, or biomass development is allowed on a preserved farm, but is limited to the needs of the agricultural operation plus 10 percent additional generation or, alternatively, that the amount of land devoted to structures supporting energy generation is limited to one percent of the total farm acreage, including preserved and unpreserved acres. For preserved farms, any development of alternative energy

must be preapproved by the SADC. If the easement is held by a county, municipality, or nonprofit, that entity gets to comment on the application. Other requirements are that the energy facilities cannot interfere with the use of the land for agriculture and must be used to provide energy to the farm directly or indirectly or to reduce its energy costs. If a farm was preserved using federal funds, it may not develop energy facilities on its land.

For commercial farms generally, Chapter 213 amends the Right-to-Farm statute to include the right to engage in the generation of power or heat from biomass, solar, or wind energy, provided that it is consistent with specific rules adopted by SADC. To retain farmland tax assessment, the amount of acreage on a farm devoted to energy-generating facilities cannot exceed a ratio of one to five acres. That is, one acre of solar facilities requires five acres of land in agricultural production. In addition, no more than 10 acres can be used for the installation and no more than two megawatts of power can be generated on those 10 acres. The farm must also meet all the basic requirements for farmland assessment and a conservation plan must be filed with and approved by the Soil Conservation District, covering the aesthetic, impervious coverage, and environmental impacts of the project. Additional rules pertaining to buffers and setbacks also exist.

A variety of farm-related programs exist to assist with solar energy development. The *Environmental Quality Incentives Program (EQIP)* includes cost-sharing for conservation practices, including solar. Grants and technical assistance can also be found via the US Department of Energy's *Solar Energy Technology Program*, and the New Jersey Board of Utilities' *Solar Energy for New Jersey Agriculture Program*.

7-4 Outreach and Incentives

With assistance from the AAC and county, the township plans to work on promoting to farmers the conservation enhancement programs that are available through the Natural Resource Conservation Service and the New Jersey Agriculture Department, including the Conservation Reserve Enhancement Program (CREP) and the Wildlife Habitat Incentives Program (WHIP). The WHIP program could be highly beneficial on farmland in environmentally sensitive areas. It is important that Alloway farmers understand what benefits they can derive from these programs. Such programs will strengthen Alloway's environmental protection goals to those of the farming community. The Appendix includes *Conservation Programs for Farmers* which lists all current programs.

Alloway Township may consider the services of a consulting municipal farmland preservation coordinator, who could work with farmers interested in preserving land under the Municipal Planning Incentive Grant Program. Such a coordinator could also possibly act to promote the use of conservation programs for farmers. Direct assistance to farmers helps to promote conservation.



A consulting municipal farmland preservation coordinator engaged by the township could work on farm promoting conservation programs. In addition, this person would annually update the Planning Incentive Grant application and would interact closely throughout the year with the SADC, the County Agricultural Development Board, and the County Farmland Preservation Coordinator that projects strengthen Alloway's efforts at farm preservation.

As stewards of the land, farmers must protect the quality of our environment and conserve the natural resources that sustain it by implementing conservation practices that improve water

quality, conserve water and energy, prevent soil erosion and reduce the use of nutrients and pesticides.

Chapter 8 - Sustainability of Agriculture



8-1 Industry Support

8-1.1 Right-to-Farm and Farm Buffers

Alloway has two ordinances designed to protect agriculture. Ordinance No. 191 adopted in 1981, supports the right to farm (RTF) all land that is considered a farm, and specifically identifies six uses. This ordinance specifies the meaning of "right to farm" states that this right applies throughout the township unless specifically prohibited by the zoning ordinances, and that it applies to all days of the week.

Ordinance No. 388 adopted in 2006, requires buffers between farmland and other land uses in Alloway Township. The ordinance requires the buffer to be a minimum of 50 feet in width and specifies screening requirements that are to be comprised of earth berms, fencing and landscaping.

The SADC offers an Agricultural Mediation Program to assist communities in resolving right-to-farm conflicts at no charge. Through this program, a trained and impartial mediator facilitates discussions between the two parties to arrive at a mutually agreed upon solution.

8-1.2 Zoning Regulations

The Alloway Township Code contains specific provisions to encourage agriculture. Section 75-56 permits poultry and turkey farms in the Agricultural and Rural Residence zones subject to requirements intended to protect the farm operation and assure the compatibility of these farms within their development context.

Section 75-58 of the Code provides requirements for roadside stands as a means to encourage the sale of agricultural products. The ordinance contains setback, parking and sign requirements related to this use.

8-1.3 Farmland Assessment Act

The New Jersey Farmland Assessment Act of 1964 allows eligible farmland to have a reduced tax assessment. To be eligible, the property must have a minimum of five acres that has been actively devoted to agriculture or horticulture for at least two years. Land beneath or pertaining to the farmhouse is ineligible, and there are also requirements for the amount of gross sales accumulated from the property. The Farmland Evaluation Advisory Committee evaluates the fair value for assessment based on each property's land use class.

Landowners who rent land to farmers must be careful to get documentation from those renters as to the value of crops raised on the rented parcels, if the landowner is to substantiate and retain the farmland assessment. Horse farms have special requirements that must be fulfilled in order to qualify for farmland assessment and retain it. The township tax assessor is a valuable source of information on meeting current requirements. The tax assessor's office is responsible for confirming the accuracy of farmland assessment applications and usage of the land.

County Agriculture Development Board

The Township strongly supports continued tax policies for farmland assessment. As stated previously, farmland assessment is the single largest factor that contributed to maintaining agriculture in the state, county and township. New Jersey has the highest property taxes in the country, which creates a high tax burden on farm buildings, reducing other competitive advantages.

8-2 Other Strategies

The primary tool that the Township has to demonstrate its support for agriculture is in the area of planning and zoning. The AAC also recognizes the value of educating residents about farming and its importance to the community. These pro-active efforts could prevent potential conflicts and provide the basis for possible marketing enhancements and economic supports. These efforts could also increase support by residents of any future funding proposals to support farming and preserve farmland. In order to advance public awareness of farming the AAC could consider partnering with other public agencies to develop literature describing the role of farming in and its importance in the Township's history. A pamphlet, targeted at new residents, could promote the recognition that Alloway is a farming community and address frequently asked questions. This information and the RTF ordinance could be distributed to new home buyers.

The Township will continue to be vigilant in its review of ordinances to ensure that they embrace and enhance the ability of farmers to earn a fair living from their land in a supportive business environment.

The Township welcomes the location of alternative fuel industries, processing plants, suppliers, and other service businesses to support agriculture.

Specifically, the Township's immediate goals to develop agriculture as an industry are:

- Use educational outreach to increase awareness among the non-farming community about the important contributions of agriculture.
- Incorporate into Township ordinances appropriate language to protect the business of farming and to permit adaptations for value-added products in an ever-changing and very competitive marketplace.
- Preserve large contiguous protected tracts of acreage that encourage viable farming operations that are insulated as much as practical from the impact of residential development.
- Encourage generational farming through educational outreach to the farming community about tax advantages and estate planning regarding investment in farming infrastructure.

- Promote advantages of farmland preservation program to the owners of at-risk farm parcels.
- Solicit input of the Agricultural Advisory Committee on all Township ordinances for intended as well as unintended impacts on the agricultural community.

Attachment A - SADO	C update to	the former	Salem	County	Green Pages
---------------------	-------------	------------	-------	--------	-------------

Construction								
Name	Work Type	Street Address	Town	Sta te	Zip Code	County	Phone	Website
Tony Brago Excavating	excavating, site work, asphalt	686 Morton Ave	Rosenhayn	NJ	08352	Cumberland	(856) 455-7514	
John Cavallaro	excavating, site work	167 County House Rd	Mt. Royal	NJ	08061	Gloucester	(856) 423-1080	
Gifford Excavation	bulldozer, pullpan, loader, backhoe	514 Bogden Blvd	Millville	NJ	08332	Cumberland	(856) 327-0011	
Ray Harvey Construction	bulldozer, pullpan, backhoe	241 Shiloh Rd	Bridgeton	NJ	08302	Cumberland	(856) 451-4512	
Michael Hitchner	bulldozer, loader, backhoe	438 Alloway- Friesburg Rd	Bridgeton	NJ	08302	Cumberland	(856) 451-5328	https://www.hitchner excavating.com/
Landolfi Contracting	bulldozer, loader, backhoe		Sewell	NJ	08080	Gloucester	(856) 478-4223	
Dave Latourette Construction	bulldozer, loader, backhoe	1391 Bridgeton Rd	Greenwich	NJ	08323	Cumberland	(856) 455-0477	http://www.davidlco nstruction.com/
Mark Lucas	concrete	31 Glassboro Rd	Monroeville	NJ	08343	Salem	(856) 472-1908	https://lucasconstructionservices.com/
Martinelli Marine	piling equipment, dragline, bulldozer, loader, backhoe	532 Columbia Rd	Hammonton	NJ	08037	Atlantic	(609) 561-9222	
Mecouch Brothers Inc.	bulldozer, excavator, loader, dump truck, gravel pit	80 Lighthouse Rd	Pennsville	NJ	08070	Salem	(856) 935-1138	http://mecouchbrothe rs.com/
Miles Concrete Co.	concrete delivery & placement	1445 Catawba Ave	Newfield	NJ	08344	Gloucester	(856) 697-3611	
Dave Mitchell	earthwork	812 Main Street	Salem	NJ	08079	Salem	(856) 339-4038	
R.E. Pierson Construction	bulldozer, heavy equipment	426 Swedesboro Rd	Pilesgrove	NJ	08098	Salem	(856) 769-8244	https://www.repierso n.com/

Paul Reber	bulldozer, loader	669 9th Street	Hammonton	NJ	08037	Atlantic	(609) 561-5009	
The Road Crew	asphalt	707 Walnut Lane	Mullica Hill	NJ	08062	Gloucester	(856) 223-5232	
Joe Robbins	bulldozer, loader, excavator, dump truck			NJ		Salem	(856) 935-2443	
Kregg Sickler	site work, concrete	110 Upper Neck Rd	Elmer	NJ	08318	Salem	(856) 466-4214	
Universal Concrete	concrete	1047 Harding Highway	Buena	NJ	08310	Atlantic	(856) 697-2660	
Dom Zanghi & Sons Inc.	bulldozer, pullpan, loader	838 Harding Highway	Buena	NJ	08310	Atlantic	(856) 697-2380	https://dom-zanghi- sons- inc.business.site/
Conestoga Buildings	barns, buildings	202 Orlan Rd	New Holland	PA	17557	Lancaster	(877) 434-3133	https://conestogabuil dings.com/
Delano Construction	pole buildings						(856) 769-3267	
Jim Farrow	pole buildings						(856) 207-5047	
Little Construction Co., Inc.	barns, buildings	1200 Campus Dr	Mount Holly	NJ	08060	Burlington	(609) 261-6000	http://www.njpolebar n.com/
Morton Buildings	barns, buildings	512 State Rt 57	Phillipsburg	NJ	08865	Warren	(908) 454-7900	https://mortonbuildi ngs.com/location/phil lipsburg-nj
Pioneer Pole Buildings, Inc.	barns, buildings	716 South Rt 183	Schuylkill Haven	PA	17972	Schuylkill	(888) 448-2505	http://pioneerpolebui ldings.com/
Sickler Construction	barns, buildings	6 Cool Run Rd	Bridgeton	NJ	08302	Cumberland	(856) 935-4366 Jeffrey Sickler	https://sicklerbuilt.co m/
							(856) 935-5623 (Gary Sickler
Sickler & Sons Inc.	barns, buildings	269 Commissioners Pike	Woodstown	NJ	08098	Salem	(856) 769-3204	

Shirk Pole Buildings	barns, buildings	807 Reading Rd	East Earl	PA	17519	Lancaster	(877) 845-6888	https://www.shirkpol ebuildings.net/
SK Construction	barns, buildings	7972 Rt 25	Spring Glen	PA	17978	Schuylkill	(717) 365-3070	http://www.skconstr uctiononline.com/
White Horse Construction	barns, buildings	5080 Leike Rd	Parkesburg	PA	19365	Chester	(610) 593-5559	https://www.whiteho rseconstructionpa.co m/
Eberly Barns	barns, buildings	520 Stauffer Rd	Lititz	PA	17543	Lancaster	(866) 391-7808	https://eberlybarns.n et/
Groffdale Barns LLC	barns, buildings	745 Strasburg Pike	Strasburg	PA		Lancaster	(717) 687-8350	https://www.groffdal ebarns.com/
Equest-Eagle Horse Barns Inc.	barns, buildings	PO Box 73	Tylersport	PA	18971	Montgomery	(215) 541-0291	
Horizon Structures	barns, buildings	5075 Lower Valley Rd	Atglen	PA	19310	Chester	(610) 593-7710	https://www.horizons tructures.com/
Farmer Boy	barns, buildings	50 West Storever Ave	Myerstown	PA	17067	Lebanon	(800) 845-3374	https://www.farmerb oyag.com/
RH Pole Barns	barns, buildings	609 9th St	Hammonton	NJ	08037	Atlantic	(609) 270-7626	https://www.rhpoleb arns.com/
RNM Construction	pole buildings		Cookstown	NJ	08511	Burlington	(609) 722-1270	
Barn Bros. LLC	barns, buildings	4850 White Horse Pike	Egg Harbor City	NJ	08215	Atlantic	(609) 965-1710	http://barnbrothersin c.com/
South Jersey Sheds & Gazebos	barns, buildings	749 Ramah Rd	Millville	NJ	08332	Cumberland	(856) 447-5150	http://www.southjers eyshedsandgazebos.c om/
B&D Builders	barns, buildings	14 N Ronks Rd	Ronks	PA	17572		(610) 637-0971	
King Construction Company LLC	barns, buildings	601 Overly Grove Rd	New Holland	PA	17557		(717) 354-4740	https://www.kingbar ns.com/

Timber Tech Engineering,	barns, buildings	22 Denver Rd, Suite B	Denver	PA	17517		(717) 335-2753	https://www.timbert
Inc. Fine Woodworking	barns, buildings	606 Rt 519	Sussex	NJ	07461		(973) 875-8779	
Graber Supply	barns, buildings	Highway 41	Atglen	PA	19310		(610) 593-3500	https://polebarn.com/
E&F Ag Systems	barns, buildings	2812 Old Philadelphia Pike	Bird-in-Hand	PA	17505		(717) 768-0304	http://www.ef- ag.com/
Concrete								
Action Supply	concrete	1413 Stagecoach Rd	Ocean View	NJ	08230	Cape May	(609) 390-0663	http://actionsupplynj .com/
	concrete	7 Havenwood Court	Lakewood	NJ	08701	Ocean	732-905-3100	http://www.claytonco .com/information/loc ations
	concrete	225 Throckmorton St	Freehold	NJ	07728	Monmouth	732-462-9483	http://www.claytonco .com/information/loc ations
Clayton Concrete	concrete	51 Goldman Drive	Cookstown	NJ	08511	Burlington	609-758-6900	http://www.claytonco .com/information/loc ations
	concrete	1025 US-1	Edison	NJ	08837		732-549-7207	http://www.claytonco .com/information/loc ations
	concrete	103 Chestnut Ave	Egg Harbor Township	NJ	08234	Atlantic	609-383-1818	http://www.claytonco .com/information/loc ations
	concrete	2 Poerte Ave North	Arlington	NJ	07031		201-955-6292	http://www.claytonco .com/information/loc ations
	concrete	100 Commerce Drive	Tinton Falls	NJ		Monmouth	732-905-3102	http://www.claytonco .com/information/loc ations

	concrete	1144 New York Ave	Ewing	NJ	08638	Mercer	609-695-0767	http://www.claytonco .com/information/loc ations
	concrete	125 Cox Crossing Road	West Creek	NJ	08092		609-597-2233	http://www.claytonco .com/information/loc ations
F.J. Fazzio Inc.	concrete	458 Elwood Ave	Pitman	NJ	08071	Gloucester	(856) 589-3760	http://fazzioconcrete.
Kennedy Concrete	concrete	1983 S East Ave	Vineland	NJ	08360	Cumberland	(856) 692-8650	http://www.kennedyc oncretenj.com/
Miles Concrete	concrete	1445 Catawba Ave	Newfield	NJ	08344	Gloucester	(856) 697-2311	
Penn-Jersey	concrete	247 Cedar Swamp Rd	Swedesboro	NJ	08085	Gloucester	(800) 553-0411	http://penn- jersey.net/
R.E. Pierson Construction	concrete	426 Swedesboro Rd	Pilesgrove	NJ	08098	Salem	(856) 769-8244	https://www.repierso n.com/
WJV Concrete	concrete	93 Pennsgrove- Pedricktown Rd	Pedricktown	NJ	08067	Salem	(856) 299-8244	
Woodbury Cement Products	concrete	60 S Evergreen Ave	Woodbury	NJ	08096	Gloucester	(856) 845-2652	
County Concrete Corp	concrete	50 Railroad Ave	Kenvil	NJ	07847	Sussex	(973) 584-7122	https://www.countyc oncretenj.com/
Silvi Group Concrete	concrete	484 Hollywood Ave	South Plainfield	NJ	07080		(800) 426-6273	http://www.silvi.com/
Lentini Ready Mix, Inc.	concrete	217 Limecrest Rd	Newton	NJ	07860	Sussex	(973) 300-4146	
Rahns Construction Material Co	concrete	211 Lower Mud Run Rd	Easton	PA	18042		(610) 250-9277	https://www.hkgroup .com/companies/rahn s-easton
SCC Concrete, Inc.	concrete	1051 River Rd	Phillipsburg	NJ	08865		(908) 859-2172	https://www.sccconcr eteinc.com/

T		1		1	1		I	
Sparta Redi-	concrete	33 Demarest Rd	Sparta	NJ	07871	Sussex	(888) 383-4651	https://www.spartare
Mix	001101 000		~parta	2.0	0.012	20122011	(888) 888 1881	dimix.com/
Bethlehem	pre-cast concrete	PO Box247, 835	Bethlehem	PA	18017		(610) 691-1336	https://bethlehempre
Precast, Inc.	pre east concrete	East North St	Beumenem	111	10011		(010) 001 1000	cast.com/
Deihls Vault &	pre-cast concrete	RD1 Route 254	Orangeville	PA	17859		(570) 458-6466	http://deihlprecast.co
Precast Co.	pre east concrete	1001 10000 204	Orangevine	111	17000		(010) 100 0100	m/
Flemington								https://www.flemingt
Precast &	pre-cast concrete	18 Allen St	Flemington	NJ	08822		(908) 782-3246	onprecast.com/
Supply, LLC								onprecast.com/
Franklin	pre-cast concrete	95 Scott Rd	Franklin	NJ	07416		(973) 827-7563	https://www.franklin
Precast	pre-cast concrete	33 Scott Ru	Frankini	1/10	07410		(913) 621-1303	precast.com/
Keystone		477 E.						http://www.keystone
Concrete	pre-cast concrete	Farmersville Rd	New Holland	PA	17557		(888) 539-2361	concreteproducts.co
Products Inc.		rarmersvine ivu						m/
M & W	nno ocat comenate	210 Durham Rd,	Ottsville	PA	18942		(610) 847-7203	https://www.mwprec
Precast	pre-cast concrete	PO Box 550	Ottsville	ГА	10942		(610) 647-7203	astsupply.com/
Precast		27E North Route						https://precastconcre
Concrete Sales	pre-cast concrete	303	Valley Cottage	NY	10989		(914) 268-4949	tesales.com/
Co.		303						tesales.com/
Precast								https://www.precast
Manufacturing	pre-cast concrete	187 Stryker's Rd	Phillipsburg	NJ	08865		(908) 454-2122	mfgco.com/
Co.								migco.com/
Modern								
Precast	concrete block	3900 Glover Rd	Easton	PA	18942		(888) 965-3227	http://www.modcon.c
Concrete	concrete block	3900 Glover Iva	Easton	IA	10942		(000) 900-0221	<u>om/</u>
Supplies								
B&B Concrete	concrete mason	811 Rt 57	Stewartsville	NJ	08886		(908) 454-1622	http://www.bbconcre
Co.	concrete mason	011 10 97	biewarisvine	1/10	00000		(300) 404-1022	teco.com/
Donald Baker								
Mason	aonavoto magon	188 Thatcher Hill	Flemington	NJ	08822		(000) 799 9115	http://www.bakerma
Contractors,	concrete mason	Rd	riemnigwn	7/10	00044	1 (908) 782-2115 1		son.com/
Inc.								

Farmer Boy Ag	concrete mason	PO Box 435, 410 East Lincoln Ave	Myerstown	PA	17067	(717) 866-7565	https://www.farmerb oyag.com/
JM Lenze Construction	concrete mason	69 Upper North Shore Rd	Branchville	NJ	07826	(973) 948-5491	
SMB Construction	concrete mason	73 Mercer St	Phillipsburg	NJ	08865	(908) 454-9530	
White Horse Construction, Inc.	concrete mason	5080 Leike Rd	Parkesburg	PA	19365	(888) 385-2360	https://www.whiteho rseconstructionpa.co m/
William R. Hunt Stonework & Masonry, LLC	concrete mason	PO Box 346	Whitehouse Station	NJ	08889	(908) 534-2194	
DML Poured Walls	concrete mason	3199 Irishtown Rd	Gordonville	PA	17529	(717) 768-0743	
Bill Wrobleski LLC	concrete mason	5 Whitehall Rd	Andover	NJ	07821	(973) 347-3888	
Brad Lauyer Masonry Contractor, LLC	concrete mason		Pattenburg	NJ	08802	(908) 735-0875	
A.A. Matulay	concrete supplies		Flemington	NJ	08822	(908) 782-9666	
Easton Block & Supply	concrete supplies	5135 Lower Mud Run Rd	Easton	PA	18040	(610) 250-7703	https://www.hkgroup .com/companies/east on-block-supply
Gamka Sales Co. Inc.	concrete supplies	983 New Durham Rd	Edison	NJ	08817	(732) 248-1400	https://www.gamka.c om/
Wehrung's Lumber & Home Center	concrete supplies	7711 Easton Rd	Ottsville	PA	18942	(610) 847-2066	https://www.wehrun gs.com/
Vianini Pipe Co.	concrete pipe	PO Box 678, 39 County Line Rd	Somerville	NJ	08876	(908) 534-4021	http://www.vianinipi pe.com/

Groffdale Concrete	pre-cast concrete	148 Brick Church	Leola	PA	17540		(717) 291-4585	https://groffdaleconcr
Walls, Inc.	P-0 0000 00-000	Rd					(1-1) -11-	ete.com/
Precise Concrete Walls, Inc.	pre-cast concrete	531 Hollander Rd	New Holland	PA	17557		(717) 355-0726	http://preciseconcret ewalls.com/
Sollenberger Silos Corp	pre-cast concrete	2216 Wayne Rd	Chambersburg	PA	17202		(717) 264-9588	https://www.sollenbe rgersilos.com/
Laneco Concrete Walls	pre-cast concrete	346 Beechdale Rd	Bird-in-Hand	PA	17505		(717) 291-4585	
Irrigation								
Agri Drain Corporation		1462 340th St	Adair	IA	50002	Adair	(800) 232-4742	https://www.agridrai n.com/
Catarina Supply Inc.		1271 Glassboro Rd	Williamstown	NJ	08094	Gloucester	(856) 728-0171	http://www.caterinas upply.com/
Kennedy Culvert &		20 Jackson Rd	Totowa	NJ	07511	Passaic	(973) 837-0700	http://www.kennedy- companies.com/
Supply		125 Sixth Ave, Suite 100	Mount Laurel	NJ	08054	Burlington	(856) 813-5000	
		395 Roycefield Rd	Hillsborough	NJ	08844	Somerset	(908) 722-7000	
		181 Horsham Rd	Horsham	PA	19044	Montgomery	(215) 672-4884	
		112 West Atlantic Ave	Clementon	NJ	08021	Camden	(856) 627-7000	
Coleman Irrigation Sales & Services		129 Canhouse Rd	Elmer	NJ	08318	Salem	(856) 358-4740	
Lee Rain		2079 E. Wheat Rd	Vineland	NJ	08361	Cumberland	(856) 691-4030	http://leerain.com/
Hoffman Irrigation		2795 Veterans Dr	Federalsburg	MD	21632	Caroline	(410) 463-1920	https://www.hoffirr.c

		180 Pecks Corner-Cohansey Rd	Bridgeton	NJ	08302	Cumberland	(856) 301-0151	
Farm-Rite Inc.		PO Box 29, 122 Old Cohansey Road	Shiloh	NJ	08353		(856) 451-1368	http://farm-rite.com/
S&L Irrigation		41425 County Rd 48	Southold	NY	11971		(631) 765-6860	https://www.sandlirr igation.com/
W.H. Milikowski, Inc.		75 Chestnut Hill, Route 190	Stafford Springs	СТ	06076		(800) 243-7170	
TRICKL-EEZ Irrigation, Inc.		3550 Chambersburg Rd	Biglerville	PA	17307		(717) 337-3030	http://trickl-eez.com/
Atlantic Irrigation		870 Long Island Ave	Deer Park	NY	11729		(516) 667-7801	
STORR Tractor Co.		3191 Hwy 22	Somerville	NJ	08876		(908) 722-9830	https://www.storrtra ctor.com/
Zimmerman Irrigation		PO Box 186, R.D. #3	Mifflinburg	PA	17844		(717) 966-9700	
Aquarius Irrigation Supply		1120 Goffle Rd	Hawthorne	NJ	07506		(973) 423-0222	https://www.aquariu ssupply.com/
RAIN-FLO Irrigation		884 Center Church Rd	East Earl	PA	17519		(717) 445-6976	https://www.rainfloir rigation.com/
Nolts Greenhouse Supply		151 E. Farmersville Rd	Ephrata	PA	17522		(717) 354-8376	http://noltsgreenhou sesupplies.com/
Well Drilling								
Aqua Tech Drilling, Inc.	well drilling/pumps/servi ce	300 Swedesboro Rd	Pilesgrove	NJ	08098		(856) 769-3400	https://www.aqtechd rill.com/

Eastern	well							https://www.eastern
Drilling	drilling/pumps/servi	781 Main Street	Sewell	NJ	08080		(856) 464-8700	drillingcompany.com
Company	ce						,	/
								https://www.dagosti
D'Agostino's		428 Landis Ave	Bridgeton	NJ	08302		(856) 451-4922	noswatersolutions.co
								m/
Samuel		DO D						1
Stothoff Co.,		PO Box, 59 Hwy 31	Flemington	NJ	08822		(908) 782-2116	https://www.stothoff wellwater.com/
Inc.		31						wellwater.com/
Colaluce Well								https://www.colaluce
& Pump		2293 Rt 57	Washington	NJ	07882		(908) 454-8008	well.com/
Service								wen.com/
Dan								
Ballentine		PO Box 178, Port	Port Murray	NJ	07865		(908) 689-7666	https://www.ballenti
Well Drilling,		Murray Rd	1 of t Wallay	110	01000		(800) 008 1000	nedrilling.com/
Inc.								
Talon Drilling		100 Lexington	Trenton	NJ	08618		(609) 538-0580	https://talondrillingc
Co.		Ave	110110011	110	00010		(000) 000 0000	ompany.com/
	well							https://www.jwjenki
J.W. Jenkins	drilling/pumps/servi	15 Brown Rd	Browns Mills	NJ	08015	Burlington	(609) 893-2657	nsandsons.com/
	ce							
Slater		764 High			.=		(2-2) 22-2	http://www.slaterbro
Brothers Well		Mountain Rd	North Haledon	NJ	07508		(973) 835-3777	therswelldrilling.co
Drilling, Inc.								m/index.html
C' W 1								
Site Work								
Contractors								
Apgar			W71- : 4	NIT	07000		(000) 005 1000	
Brothers			Washington	NJ	07882		(908) 835-1200	
Excavating Co.								1. *** . * // 1
Harrington		50 Parker Rd	Chester	NJ	07930		(908) 879-7500	http://www.harringt
Contractors								oncontractors.com/

KOR	1 Greenwood					
Companies	Place	Flemington	NJ	08822	(908) 284-2272	
S.F. Lutsky Contracting Inc.	209 Homestead Rd	Hillsborough Twp	NJ	08844	(908) 336-0682	https://www.lutzkyco ntractingnj.com/
Charles T. Matarazzo Excavating & Masonry LLC	1024 Route 173	Asbury	NJ	08802	(908) 479-2025	
John P. Martin Excavating, LLC	112 Ferry Rd	Flemington	NJ	08822	(908) 782-2512	https://www.jpmarti nexcavating.com/
A S Milkowski & Sons Contracting	249 Rocky Run Rd	Glen Gardner	NJ	08826	(908) 537-2590	
Rick Mueller Excavating, Inc.	31 Rick Rd	Milford	NJ	08848	(908) 996-3031	
William Nodzak Excavating	380 Orchard Rd	Mt. Bethel	PA	18343	(610) 588-3358	
S Snook Excavating, Inc.	150 Pelletown Rd	Lafayette	NJ	07848	(973) 875-5754	
USA Enterprises	937 Route 903	Jim Thorpe	PA	18229	(570) 325-8536	
Wantage Excavating Co.	137 Holland Rd	Sussex	NJ	07461	(973) 875-5670	http://www.wantage excavating.com/
Willever Excavating	200 Creek Rd	Phillipsburg	NJ	08865	(908) 454-6242	
Bill Wrobleski LLC	5 Whitehall Rd	Andover	NJ	07821	(973) 347-3888	

-	T	1	1		T		
Petersen	273 Mt. Lake Rd	Belvidere	NJ	07823		(908) 637-8531	
Excavating						(,	
Shane Doyle	770 Mill Lane	Hillsborough	NJ	08844		(908) 369-1350	https://shanedoylefar
Farms LLC							msllc.com/
Owl Creek	917 E Lincoln	Myerstown	PA	17067		(717) 821-0797	https://www.owlcree
Construction	Ave	1119 01 000 1111		11001		(111) 021 0101	kconstructionpa.com
EarthWay		Lebanon	NJ	08833		(908) 534-4343	
Excavating		Lebanon	149	00000		(300) 334-4343	
William R.							
Hunt	PO Box 346	Whitehouse	NJ	08889		(908) 534-2194	
Stonework &	1 O DOX 540	Station	1/10	00009		(906) 554-2194	
Masonry							
The Viersma	PO Box 224,	Allamuchy	NJ	07820		(908) 852-0552	https://wisususs.com/
Companies	Airport Rd	Allamuchy	1/10	07820		(908) 892-0992	https://viersma.com/
Richard							
Pfauth, Jr. &	239 Halls Mill Rd	Lebanon	NJ	08833		(908) 534-2535	
Son							
Bob Bowlby							
Trucking &					Hunterdon	(908) 782-1027	
Excavating							
T.1. D. 1	PO Box 78,	0.1.1					
John Peach	Pleasant Grove	Schooleys	NJ	07870		(908) 852-5875	
Excavating	Rd	Mountain					
William H.							
Wilson	210 Houses		NIT	05051		(050) F50 F0F0	
Contracting	Corner Rd	Sparta	NJ	07871		(973) 579-5353	
Co., Inc.							
Gouger							
Construction,	PO Box 3162, RR					(===)	
Excavating &	#3	Saylorsburg	PA	18353		(570) 807-6579	
Septic							
1 1	l .	1	<u> </u>	l	l		

D&V		83 Good Springs	A 1	27.7	00000	(000) 450 0011	
Construction Co.		Rd	Asbury	NJ	08802	(908) 479-6911	
A. Mokros							
Backhoe		17 Lynnbrook Dr	Lambertville	NJ	08530	(609) 737-8311	
Service, Inc.							
Construction		79 Sky Manor Rd	Pittstown	NJ	08867	(908) 996-3298	
Ravcon							https://www.ravcon.
Construction		PO Box 1098	Whitehouse	NJ	08889	(908) 482-7037	us/
Group LLC							uoi
Paul W.		718 County Rd					https://www.pwstein
Steinbeiser		519	Frenchtown	NJ	08825	(908) 996-6609	beiser.com/
Landscape							
Whispering							
Pines Land	tree clearing	462 Red Hill Rd	Pequea	PA	17565	(717) 284-9911	
Clearing &	_						
Logging							
Fence							
Installation							
Utilities		PO Box, 2022					
Forestry		Dorey Street Ext	Clearfield	PA	16830	(814) 765-7115	
Services, Inc.		Dorey Street Ext					
Farmette		67 Henry Rd	Newton	NJ	07860	(973) 300-0103	
Services		or Helli y Ita	TVCW toll	110	07000	(373) 300-0103	
Hunt's		567 State Hwy 94	Newton	NJ	07860	(973) 383-4426	
Fencing		33, 2000 1111 9 01	2.0110011	1,5	0.000	(5.5) 555 1120	
The Fence		3 Hill Hollow Rd	Pittstown	NJ	08867	(908) 735-8879	
Company						` '	
Ag Fence, LLC		PO Box 168	Hopeland	PA	17533	(717) 738-4774	
L.B. Fencing		305 Good Rd	East Earl	PA	17519	(717) 445-4764	https://lbfencing.com /

Mapledale Fencing	1748 Mapledale Rd	Elizabethtown	PA	17022	(717) 367-6319	https://www.mapled alefencing.com/
JM Fence & Sheds	Rt 46 West	Great Meadows	NJ	07838	(908) 637-8799	
Schmidt Fencing	1135 Blue Ball Rd	Watsontown	PA	17777	(570) 538-2242	
Somerset Valley Fence	685 Weston Canal Rd	Somerset	NJ	08873	(908) 752-8091	
Lapp Fence & Supply	2115 Spring Hollow Rd	Strasburg	PA	17579	(717) 687-4278	https://lappfenceand supply.com/
J-Mar Fencing LLC	133 Pond Road	Ronks	PA	17572	(717) 768-3678	https://www.jmarfencing.com/
Seamless Gutters						
Warren Valley Seamless Gutters	17 Ernella Dr	Belvidere	NJ	07823	(908) 752-5397	
Wayne Johnson & Sons, Inc.	1167 NJ-23	Kinnelon	NJ	07405	(201) 838-2358	https://waynejohnso nandsons.com/
All About Gutters		Wrightstown	NJ		(609) 901-0515	https://www.allabout guttersllcnj.com/
Bobbitt's Seamless Gutters	216 N Main St	Woodstown	NJ	08098	(856) 769-1707	www.bobbitsgutters. net